This copied document is made available for the sole purpose of enabling its consideration and review as part of a planning process under the process under t

NOTICE OF AN APPLICATION FOR PLANNING PERM 387. The document must not be used for any purpose which may breach any copyright.

The land affected by the application is located at:	1/542A Lake Tyers Beach Road LAKE TYERS BEACH 3909 Lot: 1 PS: 802736
The application is for a permit to:	Development of a Dwelling
A permit is required under th	ne following clauses of the planning scheme:
Planning Scheme Clause	Matter for which a permit is required
43.02-2 (DDO)	Construct a building or construct or carry out works
44.01-2 (EMO)	Construct a building or construct or carry out works
44.06-2 (BMO)	Construct a building or construct or carry out works
The applicant for the permit is:	Development Solutions Victoria Pty Ltd
The application reference number is:	5.2024.390.1

You may look at the application and any documents that support the application free of charge at: https://www.eastgippsland.vic.gov.au/building-and-development/advertised-planning-permit-applications

You may also call 5153 9500 to arrange a time to look at the application and any documents that support the application at the office of the responsible authority, East Gippsland Shire. This can be done during office hours and is free of charge.

Any person who may be affected by the granting of the permit may object or make other submissions to the responsible authority.

An objection must •

- be made to the Responsible Authority in writing,
- include the reasons for the objection, and
- state how the objector would be affected.

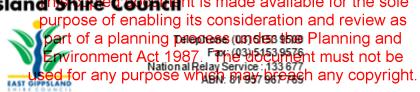
The responsible authority must make a copy of every objection available at its office for any person to inspect during office hours free of charge until the end of the period during which an application may be made for review of a decision on the application.

The Responsible Authority will not decide on the application before:	Subject to the applicant giving notice
--	--

If you object, the Responsible Authority will tell you its decision.

East Gippslandh Shine Commitnt is made available for the sole

273 Main Street (PO Box 1618) Bairnsdale VIC 3875 Website www.eastqippsland.vic.qov.au Email feedback@eqipps.vic.qov.au Follow us on Twitter @eqsc



Planning Permit Application

Applicant Details:							
Name:							
Business trading name: (if applicable)	DEVELOPMENT	SOLUTION	IS VICTOR	RIA PTY L	TD		
Email address:							
Postal address: 48 BAILEY STI	REET BAIRNSDAL	.E					
				Postco	de	3 8	7 5
Phone number: Home:	Work		Mob	ile:			
Owners Details: (if not the applicant)							
Name: HARRIET ELIZABETH (COPELAND						
Business trading name: (if applicable)	DEVELOPMENT S	OLUTIONS	VICTORI	A PTY LTI)		
Email address:							
Postal address: 48 BAILEY STRE	ET, BAIRNSDA	\LE					
				Postco	de :	3 8	7 5
Phone number: Home:	Work:		Mob	ile:			
Description of the Land:							
Street number: 1/542A	Street name: LAKI	E TYERS E	BEACH RO	OAD			
Town: LAKE TYERS				Postco	de	3 9	0 9
Legal Description:							
Lot Number: 1	lan ☐ Title plan 🛚	Plan of Sub	division	Number:	802	2736	3C
Crown Allotment Number:		Se	ection Num	ber:			
Parish/Township Name:							
Has there been a pre-application meet	ing: Yes No	Officers nar	ne:				
Your reference number: 24133							

The East Gippsland Shire Council asks for details about you to collect rates, approve permits and licences, and run a range of community services. The information you give to us on this form is used only for the reasons set out in the form and is not given to anybody else. Sometimes we may supply details about you to someone else, but only if we are allowed by law, or to protect someone or property.

When submitting documents to Council you are confirming that you have authority to use those documents. In the event that the giving of notice is required pursuant to Section 52 of the Planning and Environment Act 1987, you permit documents submitted as part of this application, including your full contact information to be made available for public viewing on Council's website

East Gippslandh Share Comment is made available for the sole

273 Main Street (PO Box 1618)
Bairnsdale VIC 3875
Website www.eastqippsland.vic.qov.au
Email feedback@eqipps.vic.qov.au
Follow us on Twitter @eqsc

purpose of enabling its consideration and review as part of a planning prepase (under the Planning and Environment Act 1987. Frie 3652 Then the must not be used for any purpose which may be pack any copyright.

agreement or other obligation such as an easement or building	✓ Yes	□No	
Will the proposal result in a breach of a registered covenant reagreement?	☐ Yes	☑ No	
Description of proposal: Describe the use, development or of DEVELOPMENT OF A DWELLING	other matter which nee	eds a permit:	
Existing conditions: Describe how the land is used and deve	eloped currently:		
VACANT LAND			
Estimated cost of development: Note: You may be required to verify this estimate	\$ 650,000		
If you need more space or have more information, please attac	h with this form.		
Please make sure that:			
Form is filled in fully and signed			
☐ The correct fee is paid or payment enclosed			
☐ Attached any supporting information or documents			
Required - Title (must have been generated within the p	ast 30 days)		

- Covenants or Section 173 agreements
- Site plan/floor plan/elevations
- Planning report
- Supporting information/reports (e.g. Land Capability Assessment, Bushfire Management Statement, Geotechnical report/waiver)

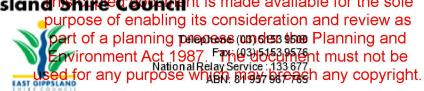
Privacy Statement

The East Gippsland Shire Council asks for details about you to collect rates, approve permits and licences, and run a range of community services. The information you give to us on this form is used only for the reasons set out in the form and is not given to anybody else. Sometimes we may supply details about you to someone else, but only if we are allowed by law, or to protect someone or property.

When submitting documents to Council you are confirming that you have authority to use those documents. In the event that the giving of notice is required pursuant to Section 52 of the Planning and Environment Act 1987, you permit documents submitted as part of this application, including your full contact information to be made available for public viewing on Council's website

East Gippslandh Shine Council nt is made available for the sole

273 Main Street (PO Box 1618) Bairnsdale VIC 3875 Website www.eastgippsland.vic.gov.au Email feedback@egipps.vic.gov.au Follow us on Twitter @egsc



Declaration:

I declare that I am the applicant and that all the information in this application is true and correct and the owner (if not myself) has been notified of the permit application.

I confirm that I have authority to use the relevant documents.

In the event that the giving of notice is required pursuant to Section 52 of the Planning and Environment Act 1987, I permit documents submitted as part of this application, including my full contact information, to be made available for public viewing on Council's website.

						
Applicant	signature					
Name:	DEVELOPMENT SOLUTIONS VICTORIA PTY LTD	Date: 18th November 2024				
Office Use Only:						
Reference	Number: AP/D/PP/ Method of Payment: Cash Chec	que Credit Card Eftpos				
Amount Pa	aid: \$ Receipt Number:	Receipt Date:/				

Submitting your application:

Electronic	Fax to 03 5153 9576 Email to planning@egipps.vic.gov.au		
Mail	Post the signed, completed form together with any applicable fees or copies of any documentation to; PO Box 1618 BAIRNSDALE VIC 3875.		
In Person	Bring the completed form and supporting documents to any of the following locations;		
	Service Centre Opening Hours: 8:30am to 5:00pm. Monday to Friday.	Bairnsdale Corporate Centre: 273 Main Street. Bairnsdale Service Centre: 24 Service Street. Bairnsdale Business Centre: 34 Pyke Street. Lakes Entrance Service Centre: 18 Mechanics Street. Omeo Service Centre: 179 Day Avenue. Orbost Service Centre: 1 Ruskin Street. Paynesville Service Centre: 55 The Esplanade.	
	Mallacoota Service Centre Opening Hours: Monday and Tuesday 10.00am to 2.00pm Wednesday, Thursday, Friday 2.00pm to 5.00pm	Mallacoota Service Centre: 70 Maurice Avenue	

Privacy Statement

The East Gippsland Shire Council asks for details about you to collect rates, approve permits and licences, and run a range of community services. The information you give to us on this form is used only for the reasons set out in the form and is not given to anybody else. Sometimes we may supply details about you to someone else, but only if we are allowed by law, or to protect someone or property.

When submitting documents to Council you are confirming that you have authority to use those documents. In the event that the giving of notice is required pursuant to Section 52 of the Planning and Environment Act 1987, you permit documents submitted as part of this application, including your full contact information to be made available for public viewing on Council's website



Copyright State of Victoria. No part of this publication may be reproduced except as permitted by the Copyright Act 1964 roun, to copyright State of Victoria. No part of this publication may be reproduced except as permitted by the Copyright Act 1964 round in the form obtained from the LANDATA REGD TM System. None of the State of Victoria, its agents of contractors, accepts responsibility for any subsequent publication or reproduction of the information.

The Victorian Government acknowledges the Traditional Owners of Victoria and pays respects to their ongoing connected to the property of a planning process under the Planning and part of a planning process under the Planning and

REGISTER SEARCH STATEMENT (Title Sea Fon) romment Act 1987. The document not be used for any purpose which may breach any copyright.

VOLUME 12085 FOLIO 648

Security no : 124119141344S Produced 18/10/2024 02:16 PM

LAND DESCRIPTION

Lot 1 on Plan of Subdivision 802736C. PARENT TITLE Volume 11103 Folio 200 Created by instrument PS802736C 30/05/2019

REGISTERED PROPRIETOR

Estate Fee Simple
Sole Proprietor
HARRIET ELIZABETH COPELAND
AY175987L 05/07/2024

ENCUMBRANCES, CAVEATS AND NOTICES

COVENANT AG337022M 09/02/2009 Expiry Date 01/01/2030

Any encumbrances created by Section 98 Transfer of Land Act 1958 or Section 24 Subdivision Act 1988 and any other encumbrances shown or entered on the plan set out under DIAGRAM LOCATION below.

DIAGRAM LOCATION

SEE PS802736C FOR FURTHER DETAILS AND BOUNDARIES

ACTIVITY IN THE LAST 125 DAYS

NUMBER STATUS DATE
AY159782W (E) NOMINATION OF ECT TO LC Completed 01/07/2024
AY175987L (E) TRANSFER Registered 05/07/2024

----- SEARCH STATEMENT-----END OF REGISTER SEARCH STATEMENT-----

Additional information: (not part of the Register Search Statement)

Street Address: UNIT 1 542A LAKE TYERS BEACH ROAD LAKE TYERS BEACH VIC 3909

ADMINISTRATIVE NOTICES

NIL

eCT Control 20726L HIBBERT & HODGES LAWYERS Effective from 05/07/2024

DOCUMENT END





This copied document is made available for the sole **Imaged Document Exercise Imaged Document Exercise Imaged Document Exercise Image Im**

The document following this cover sheet is an imaged document supplied by LANDATA®, Secure Electronic Registries Victoria.

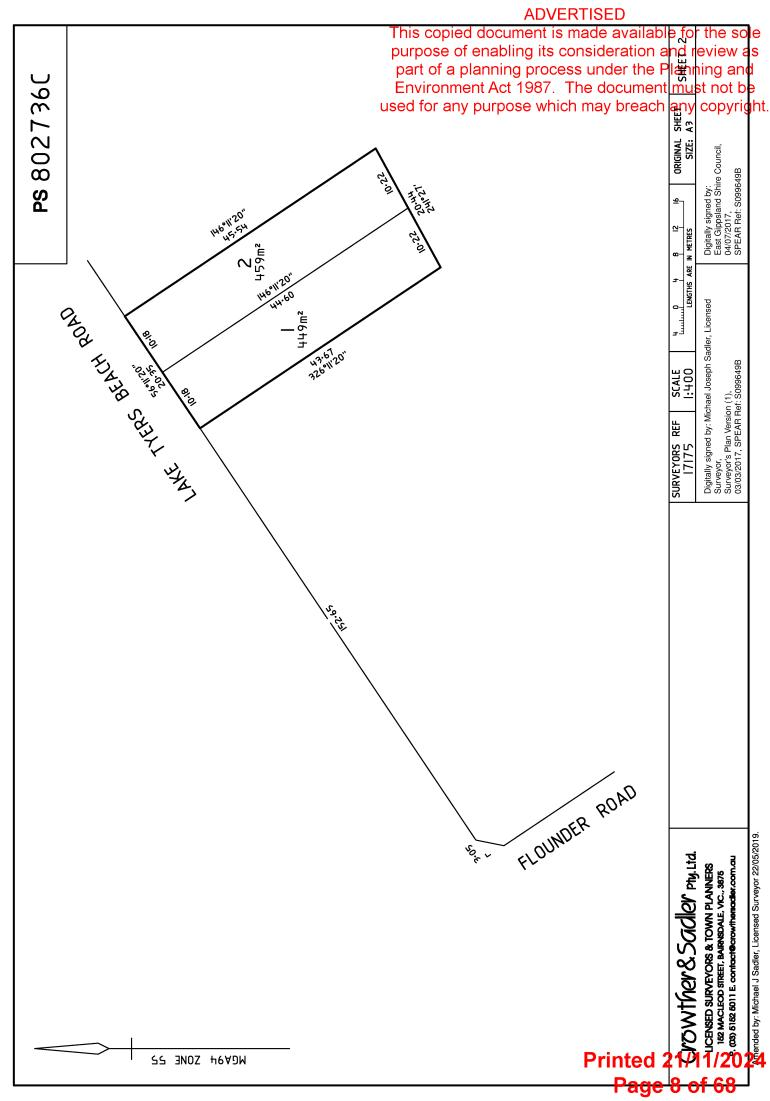
Document Type	Plan
Document Identification	PS802736C
Number of Pages	2
(excluding this cover sheet)	
Document Assembled	18/10/2024 14:16

Copyright and disclaimer notice:

© State of Victoria. This publication is copyright. No part may be reproduced by any process except in accordance with the provisions of the Copyright Act 1968 (Cth) and for the purposes of Section 32 of the Sale of Land Act 1962 or pursuant to a written agreement. The information is only valid at the time and in the form obtained from the LANDATA® System. None of the State of Victoria, LANDATA®, Secure Electronic Registries Victoria Pty Ltd (ABN 86 627 986 396) as trustee for the Secure Electronic Registries Victoria Trust (ABN 83 206 746 897) accept responsibility for any subsequent release, publication or reproduction of the information.

The document is invalid if this cover sheet is removed or altered.

PLAN	OF SUBDIVIS	SION	Pr ÆDI ₹	pied document is made available for the sole ₹⊙∫ erabling its ₨ s呙⊕⊋of 雾ල feview as f a planning process under the Planning and
LOCATION OF L	_AND		Envira	nment Acts 1,987 cil The document must not be
PARISH:	COLQUHOUN		used for	any nurpose which may breach any copyrigh
TOWNSHIP:	EAST CUNNINGHAME			rmit Reference: 386/2016/P erence Number: S099649B
SECTION:	EAST COMMINGHALIE		Certification	1
CROWN ALLOTMENT	 : 6 (PART)		This plan is ce	certified under section 6 of the Subdivision Act 1988
CROWN PORTION:	———		Public Open S	Space
TITLE REFERENCE:	VOL 11103 FOL 200			nt for public open space under section 18 of the Subdivision Act 1988
	702 11107 702 200		has not been	n made ned by: Aaron David Hollow for East Gippsland Shire Council on 04/07/2017
LAST PLAN REFEREN	ICE: LOT 5 - PS620094F			of Compliance issued: 04/10/2018
POSTAL ADDRESS: (at time of subdivision)	542A LAKE TYERS E LAKE TYERS BEACH,	•	Glatement of	or Compilative Issued. C44 10/2010
MGA CO-ORDINATES: (of approx centre of lar in plan)		ZONE: 55 GDA 94		
VESTIN	G OF ROADS AND/OR RES	ERVES		NOTATIONS
IDENTIFIER	COUNCIL/BODY	/PERSON		
NIL	NIL			
	NOTATIONS			
DEPTH LIMITATION 15.24 N	TETRES BELOW THE SURFACE			
SURVEY: This plan is based on si STAGING: This is not a staged su Planning Permit No. 386. This survey has been co In Proclaimed Survey Are	bdivision. /2016/P nnected to permanent marks	No(s). 76 & 78		
		EASEM	ENT INFORMAT	TION
LEGEND: A - Appurtena	nt Easement E - Encumber		? - Encumbering Easema	
**				
Easement Reference	Purpose	Width (Metres)	Origin	Land Benefited∕In Favour Of
Crowthors	Sadler Pty.Ltd.	SURVEYO	RS FILE REF: 7	175 ORIGINAL SHEET SHEET I OF 2 SHEETS
LICENSED SURVEYOR 152 MACLEOD STREET.	RS & TOWN PLANNERS BAIRNSDALE, VIC., 3875 BOTTO THE BOTT	Digitally signed by: Surveyor, Surveyor's Plan Ver 03/03/2017, SPEAF	Michael Joseph Sadler, L	PI AN REGISTERED







This copied document is made available for the sole Imaged Document & freetsideration and review as part of a planning process under the Planning and Environment Act 1987. The document must not be used for any purpose which may breach any copyright.

The document following this cover sheet is an imaged document supplied by LANDATA®, Secure Electronic Registries Victoria.

Document Type	Instrument
Document Identification	AG337022M
Number of Pages	2
(excluding this cover sheet)	
Document Assembled	18/10/2024 14:16

Copyright and disclaimer notice:

© State of Victoria. This publication is copyright. No part may be reproduced by any process except in accordance with the provisions of the Copyright Act 1968 (Cth) and for the purposes of Section 32 of the Sale of Land Act 1962 or pursuant to a written agreement. The information is only valid at the time and in the form obtained from the LANDATA® System. None of the State of Victoria, LANDATA®, Secure Electronic Registries Victoria Pty Ltd (ABN 86 627 986 396) as trustee for the Secure Electronic Registries Victoria Trust (ABN 83 206 746 897) accept responsibility for any subsequent release, publication or reproduction of the information.

The document is invalid if this cover sheet is removed or altered.

"The Transferees with the intent that the benefit of this covenant shall be attached to and run at Law and in equity with the whole of the land comprised in Plan of Subdivision No. PS620094F (other than the land hereby transferred) and each and every part thereof until the 1st January 2030 and that the burden of this covenant will be annexed to and run at law and in equity with the land hereby transferred and each and every part thereof until the 1st January 2030 and be set out as an encumbrance at the foot of the Certificate of Title to be issued pursuant to this Transfer HEREBY for themselves their respective heirs executors administrators and transferees COVENANTS with the said MARIE ANNE TANNER and BRIAN JOHN BRODRIBB their successors and transferees and other the registered proprietors for the time being of the whole of the land comprised in the said Plan of Subdivision and each and every part thereof (other than the land hereby transferred) that the transferee will not prior to 1st January 2030:-

A. Erect place permit licence or authorise on the said land any building being a single dwelling hour unless built only of new materials and unless such building contains a floor area of not less than one hundred and twenty (120) square metres within the

Continued on T2 Page 2.

Approval No. 2177058	A ORDER TO REGISTER		STAMP DUTY USE ONLY
T2	Please regis	ter and issue title to	Stromp is SRO Consideration / Advance S
O VICTORIA	Signed	Cust. Code:	MC:T Counterpart / College / Upstamp Gransaction No. 3748/1009

Delivered by LANDATA®, timestamp 18/10/2024 14:16 Page 2 of 2

12.1.09

ADVERTISED

[Details continued] This copied document is made available for the sole purpose of enabling its consideration and review as

outer walls thereof calculated by excluding the area of any carport garage terrance personal and the antique making and area of at least 75% brick, brick veneer, masonry, stone, glass, timber or crown being a read and having a roof of salest not be claytile, cement tile, zinculume or colour bonded material;

- B. Erect place permit licence or authorise on the said lot any outbuilding built with other than new materials of the same type as the main dwelling hour;
- C. Use or permit the use of the said land for any service industrial offensive or noxious purpose;
- D. Use or permit to be used the said land or any part thereof for the purpose of parking garaging or servicing of any motor vehicle in excess of five (5) tonnes;
- E. Use or permit the use of the said land or any building thereon for the purpose of commercial breeding, boarding or training kennels for cats dogs or to keep poultry in excess of twenty (20) birds or for pig farming.

Daled. 18677.	1		1 =
Execution and attestation:			
Signed by the said MARIFLAINNE T	ANNER)	
in the presence of:)	
)	
Witness:)	
-			
Signed by the said BRIAN JOHN BI	RODRIBB)	
in the presence of:		í	······
•	•)	
Witnes	747)	
_			
		,	•
Signed by the said JASON DAVID C	CARSTAIRS)	
and KATHERINE EMILY CARST	AIRS in the presence of:)	
	-)	,
Witness:)	

Approval No. 2177058A

T2 Page 2

AG337022M

09/02/2009 \$485 45 Tinted 21/11/2024

Page 11 of 68

THE BACK OF THIS FORM MUST NOT BE USED

LEAP Legal Software

This copied document is made available for the sole CHRIS O'BRIEN CONSULTING CIVIL S. STPART of a planning process under the Planning and Environment Act 1987. The desument must not be used for any purpose which may breach any copyright.

Reference No: B24344

Project No: 240724

25/07/2024

TDH Design NICHOLSON Vic 3882

Attn: Tom Hardy

Email:

Dear Tom.

RE: Proposed Dwelling & Swimming Pool (Earthworks > 1m)

542 Lake Tyers Beach Road, Lake Tyers Beach

Chris O'Brien & Company Pty Ltd have been engaged by Tom Hardy of TDH Design to determine whether or not a full Geotechnical risk assessment report is required for the proposal to construct a new dwelling & swimming pool (earthworks > 1m) at 542 Lake Tyers Beach Road, Lake Tyers Beach Vic 3909. An erosion management overlay exists over the property.

The purpose of this letter is to determine if the works to be carried out on this site will be a risk to the surrounding environment and is to be used in the planning application process only. This letter is not a soil classification report and shall not be used for this purpose.

Information contained in this letter is from a visual inspection of the site and based on information supplied to Chris O'Brien & Company Pty Ltd on the work to be completed on the site.

The site was inspected by Andrew Powell on the 25th July 2024

Inspection of the allotment confirmed no erosion problems currently exist. The allotment is clear of any significant vegetation and has an excellent cover of grass. The allotment falls mostly towards the north with maximum falls of about 1 in 40 observed. Photos of the site showing what is described are attached to this report.

Worked required for the proposed development will require some minor earthworks for the dwelling and excavation of shallow footings, however earthworks greater than 1m will be required for the swimming pool. During any earthworks it is recommended that protection barriers such as silt fences are placed on the downslope side of all works to protect all downslope assets. Provided this is done we expect no environmental risks from these works. Batters created for the pool will be stabilised once the swimming pool has been placed.

TDH Design

Proposed Development at 542 Lake Tyers Beach No. 240724 review as part of a planning process under the Planning and Stormwater created from the proposed development will be discharge via a system of underground pipes with no environmental risks expected from this source.

This copied document is made available for the sole project No. 240724 review as part of a planning process under the Planning and discharge via a system of underground pipes with no environmental risks expected from copyright.

We therefore suggest that a full geotechnical risk assessment report is not required for this development as long as precautions as listed above are strictly adhered to, we anticipate no environmental risks on this site with the work to be undertaken.

Should you need to clarify anything, please contact the Andrew Powell

Yours faithfully,

Andrew Powell Assoc.Dip (Civil) for CHRIS O'BRIEN & COMPANY PTY LTD

TDH Design
Proposed Development at 542 Lake Tyers Beach Road, each Eyers Beach Per Design Photos below show the general layout of the allothent Act 1987. The document must not be used for any purpose which may breach any copyright.




This copied document is made available for the sole

Proposed Development at 542 Lake Tyers Beach Road, Lake Tyers



TDH Design
Proposed Development at 542 Lake Tyers Beach Road, Fake Tyers Beach Planning process under the Planning and Environment Act 1987. The document must not be

used for any purpose which may breach any copyright.



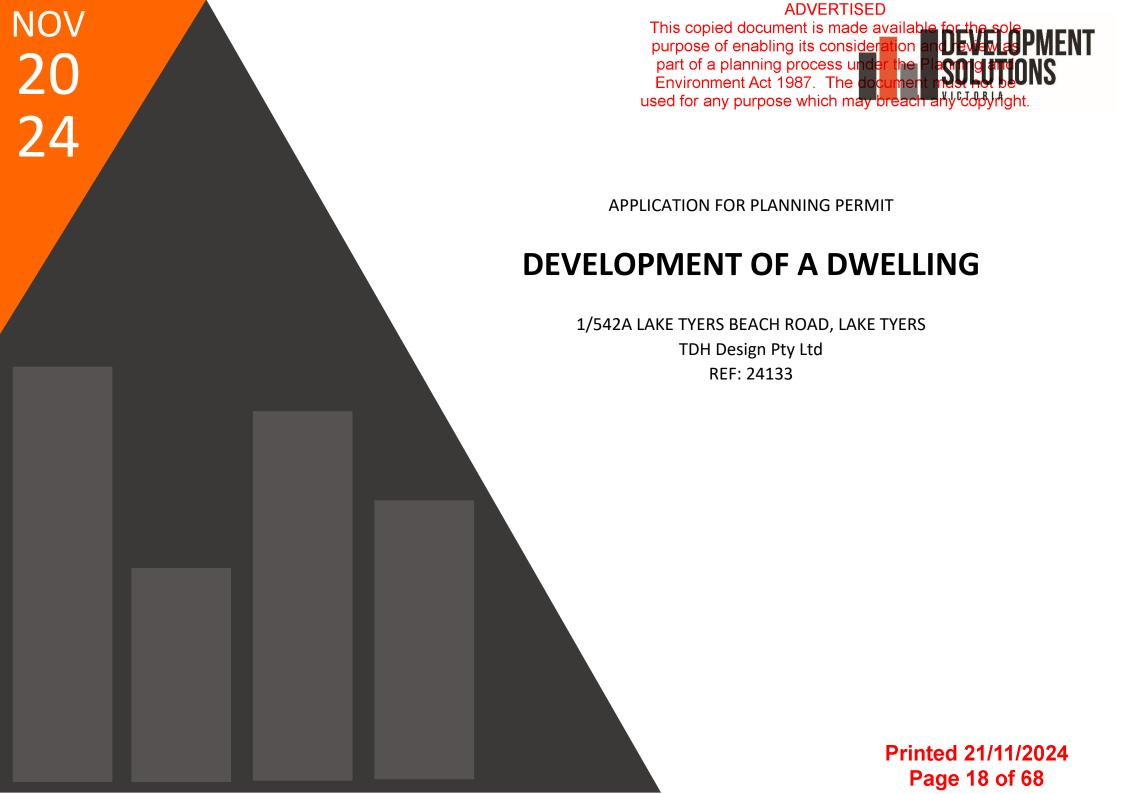


This copied document is made available for the sole purposed Development at 542 Lake Tyers Beach Road, Lake Tyers





©COB&Co 2024



This copied document is made available for the sole purpose of enabling its consideration, and review as part of a planning process under the Planning and Environment Act 1987. The document must not be used for any purpose which may breach any copyright.

CONTENTS

1	Introduction	4
2	Site Context	5
3	The Proposal	10
4	Zones and Overlays	11
5	Planning Assessment	17
6	Conclusion	19

APPENDIX

- A Copy of Title and Plan of Subdivision
- **B** Proposed Development Plans
- **C** Geotechnical Risk Assessment Waiver
- **D** Bushfire Management Report

DOCUMENT REVISION

1 Draft Rep	ort DAC	07/11/2024
-------------	---------	------------

2 Final Report CMC 08/11/2024

DSV Ref: 24133

ADVERTISED This copied document is made available to the real plake tyers purpose of enabling its consideration and review as part of a planning process under the Planning and Environment Act 1987. The document must not be used for any purpose which may breach any copyright. Page 20 of 68

This copied document is made available for the sole purpose of enabling its consideration and review as part of a planning process under the Planning and Environment Act 1987. The document must not be used for any purpose which may breach any copyright.

1. INTRODUCTION

Development Solutions Victoria Pty Ltd act on behalf of Tom Hardy, the applicant for this planning permit application for the development of a dwelling at 1/542A Lake Tyers Beach Road, Lake Tyers.

This submission and supporting documentation provide details of the subject site, relevant planning controls and policies and delivers an assessment against the provisions of the East Gippsland Planning Scheme.

The proposal is seeking approval for a dwelling that will be in keeping with the character of the area.

The proposal is consistent with the objectives of the East Gippsland Planning Scheme, is an appropriate development in this location and will result in a positive planning outcome.

	used for any purpose which may breach any copyright	
Address	1/542A, LAKE TYERS BEACH ROAD, LAKE TYERS	
Site Description	Lot 1 on Plan of Subdivision 802736C	
Title Particulars	Vol 12085 Fol 648	
Site Area	449m²	
Proposal	Development of a Dwelling	
Planning Scheme	East Gippsland Planning Scheme	
Zone	General Residential Zone – Schedule 1 (GRZ1)	
Overlays	Design and Development Overlay – Schedule 11 (DDO11)	
	Erosion Management Overlay (EMO)	
	Bushfire Management Overlay (BMO)	
Aboriginal Cultural Heritage	Identified as an area of Cultural Heritage Sensitivity	
Permit Triggers	Clause 44.06-2 Bushfire Management Overlay - Buildings and Works	
	Clause 43.02-2 Design and Development Overlay - Buildings and Works	
	Clause 44.01-2 Erosion Management Overlay - Buildings and Works	
Referrals	No referrals required	
Notice	Exempt from notice at Clause 44.06-7 and 44.01-7	
Work Authority Licence	No work authority licence on or immediately surrounding the site	
Planning Scheme	Municipal Planning Strategy – Clause 02	
requirements	Settlement – Coastal settlements – Clause 02.03-1	
	Environmental and landscape values – Clause 02.03-2	
	Environmental risks and amenity – Clause 02.03-3	
	Built environment and heritage – Clause 02.03-5	
	Planning Policy Framework – Clause 10	
	Settlement – Clause 11	
	Environmental and landscape values – Clause 12	
	Environmental risks and amenity – Clause 13	
	Erosion and landslip – Clause 13.04-25	
	Built environment and heritage – Clause 15	
	Housing – Clause 16 Bushfire Management Overlay – Clause 44.06	
	Design and Development Overlay – Clause 43.02	
	Erosion Management Overlay – Clause 44.01	
	Decision guidelines – Clause 65	
	DECISION EGINES – CIAUSE DJ	

This copied document is made available for the sole purpose of enabling its consideration and review as part of a planning process under the Planning and Environment Act 1987. The document must not be

used for any purpose which may breach any copyright.

Figure 1 – Locality Plan – 1/542A Lake Tyers Beach Road, Lake Tyers (source: mapshare.vic.gov.au)

517 529 524 544 548 1544 10 7711 Count 10 77

Figure 2 – Locality Plan – 1/542A Lake Tyers Beach Road, Lake Tyers (source: mapshare.vic.gov.au)

2. SITE CONTEXT

Site

The subject site is located at 1/542A Lake Tyers Beach Road, Lake Tyers. A copy of the Title and Plan of Subdivision is contained in *Appendix A*. The title is affected by restrictive Covenant AG337022M.

Covenant AG337022M

The Covenant provides restrictions on building size, materials and uses of the land. The proposed dwelling does not contravene any condition set out in the above-mentioned covenant.

The site is rectangular in shape with a total area of approximately 449m² and is currently vacant land.

The site is relatively flat and does not contain any vegetation. Details of the site are depicted in the photographs provided below.

Access to the site is existing via a concrete crossover and gravel driveway along the northern boundary connecting directly to Lake Tyers Beach Road. Lake Tyers Beach Road is a bitumen sealed road, traversing in a northeast to southwest direction.

This copied document is made available for the sole purpose of enabling its consideration and review as part of a planning process under the Planning and Environment Act 1987. The document must not be used for any purpose which may breach any copyright.

Surrounds

The land in this locality is a combination of public and residential land.

The boundaries of the site are delineated with a combination of fencing, including timber paling fencing along the western and southern boundaries, a combination of brick, timber and temporary fencing along the eastern boundary and temporary fencing along the northern boundary.

Adjoining the northern boundary of the subject site is Lake Tyers Beach Road and further existing residential development. Adjoining the eastern and southern boundaries comprises of existing residential development. Adjoining the western boundary contains a driveway and further residential development.

Lake Tyers Beach is a small residential community adjoining Lake Tyers and the Ninety Mile Beach. Lake Tyers is a popular fishing location east of Lakes Entrance. Lakes Entrance is one of the main East Gippsland towns with a strong residential and tourism focus. Lakes Entrance has a high level of community and commercial services and facilities.

The subject site in relation to Lake Tyers is shown in the aerial photograph below.





This copied document is made available for the sole purpose of enabling its consideration and review as part of a planning process under the Planning and Environment Act 1987. The document must not be used for any purpose which may breach any copyright.



Photograph 2 – Subject site at 1/542A, Lake Tyers Beach Road, Lake Tyers.



Photograph 4 – Western boundary of the subject site facing southwest



Photograph 6 - Entry to the subject site facing northeast showing concrete footpath.



Photograph 3 – Existing driveway access to subject site at 1/542A, Lake Tyers Beach Road, Lake Tyers.



Photograph 5 – Subject site facing north showing Lake Tyers Beach Road.



Photograph 7 – Neighbouring property adjoining the western boundary at 540B Lake Tyers Beach Road, Lake Tyers.

This copied document is made available for the sole purpose of enabling its consideration and review as part of a planning process under the Planning and Environment Act 1987. The document must not be used for any purpose which may breach any copyright.



Photograph 8 –Neighbouring property adjoining the eastern boundary at 542B Lake Tyers Beach Road, Lake Tyers.



Photograph 10 – Lake Tyers Beach Road facing northeast.



Photograph 9 – Neighbour opposite subject site at 541 Lake Tyers Beach Road, Lake Tyers.



Photograph 11 – Lake Tyers Beach Road facing southwest.

This copied document is made available for the sole purpose of enabling its consideration and review as part of a planning process under the Planning and Environment Act 1987. The document must not be

3. THE PROPOSAL

This application seeks approval for development of a dwelling. The proposed development plans are contained in *Appendix B*.

The proposed dwelling will be centrally located on the site with a setback of approximately 6 metres to the northern boundary being Lake Tyers Beach Road, 200mm to the eastern boundary and 2 metres to the western boundary.

The proposal will have a total site coverage of approximately 237m² including the driveway. The proposed dwelling will have a building footprint of approximately 180m² and will be a double storey dwelling. The overall height of the proposed dwelling will be 8.1 metres.

The finished materials and colours of the proposed dwelling will include a combination of rendered lightweight cladding, James Hardie Oblique fibre cement cladding, metal wall cladding in the Colorbond colour Surfmist, rendered Hebel panel in the colour cotton grey, stone cladding, rendered brick veneer and vertical timber slats. The roof will be Colorbond metal sheeting in the Colorbond colour Surfmist. An extract from the plans of the proposed colour and material finishes and

elevations are provided below and in some provid

Vehicle access to the site is existing via a concrete crossover and gravel driveway directly from Lake Tyers Beach Road along the northern boundary, however, will be upgraded to concrete as indicated on the proposed development plans.

The proposed dwelling will connect to all available services including reticulated water, sewerage, electricity, telecommunications and the existing road network.

Drainage from the proposed development will be directed to the legal point of discharge to the satisfaction of the responsible authority



Figure 3 – Finished colors – Tom Hardy Designs

level building surface for the proposed dwelling, with earthworks exceeding 1 metre in depth required for the installation of the proposed swimming pool. A Geotechnical Risk Assessment waiver is contained in *Appendix C*.

The subject site can achieve a BAL 12.5 rating, a Bushfire Management Report is contained in **Appendix D.**

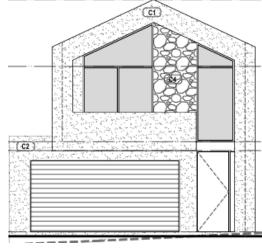


Figure 4 - North elevation - Tom Hardy Designs

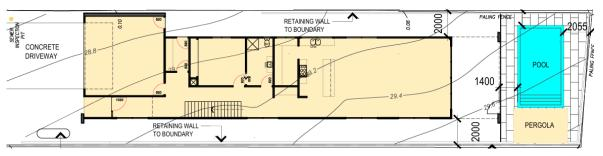


Figure 5 – Site plan – Tom Hardy Designs

This copied document is made available for the sole purpose of enabling its consideration and review as part of a planning process under the Planning and Environment Act 1987. The document must not be

4. ZONES AND OVERLAYS

General Residential Zone - Schedule 1

The purpose of the General Residential Zone is:

- To implement the Municipal Planning Strategy and the Planning Policy Framework.
- To encourage development that respects the neighbourhood character of the area.
- To encourage a diversity of housing types and housing growth particularly in locations offering good access to services and transport.
- To allow educational, recreational, religious, community and a limited range of other non-residential uses to serve local community needs in appropriate locations.

An extract of the General Residential Zone Map is provided in Figure 6.

A permit is not required for the use and development of one dwelling on a lot under the provisions of the General Residential Zone.

Clause 32.08-4 provides the minimum garden area for an allotment between 400 and 500m² is 25%. The proposal meets the garden area requirement.

As such a permit is not required, theed for any purpose which may breach any copyright. addressed further.



Figure 6 – Zoning Map – (source - mapshare.vic.gov.au)

This copied document is made available for the sole purpose of enabling its consideration and review as part of a planning process under the Planning and Environment Act 1987. The document must not be

Bushfire Management Overlay

The purpose of the Bushfire Management Overlay is:

- To implement the Municipal Planning Strategy and the Planning Policy Framework.
- To ensure that the development of land prioritises the protection of human life and strengthens community resilience to bushfire.
- To identify areas where the bushfire hazard warrants bushfire protection measures to be implemented.
- To ensure development is only permitted where the risk to life and property from bushfire can be reduced to an acceptable level.

An extract of the Bushfire Management Overlay map is provided in *Figure 7*.

Clause 44.06-2 provides a permit is required to construct a building or construct or carry out works associated with accommodation.

Clause 44.06-4 provides an application must meet the requirements of Clause 53.02 unless the application meets all of the requirements specified in a schedule to this overlay.

A schedule to this overlay must sefet any put hosp which may him achains con which substitute approved measures, additional alternative measures and additional or substitute decision guidelines for the purposes of Clause 53.02. There is no schedule applicable to the subject site.

approval under the provisions of the Bushfire Management Overlay and Clause 53.02-3.1 and as such the decision guidelines are addressed below in Section 5.

A Bushfire Management Report is contained in Appendix D.



Figure 7 – Bushfire Management Overlay – (source - mapshare.vic.gov.au)

Design and Development Overlay – Schedule 11

The purpose of the Design and Development Overlay is:

- To implement the Municipal Planning Strategy and the Planning Policy Framework.
- To identify areas which are affected by specific requirements relating to the design and built form of new development.

An extract of the Design and Development Overlay Map is provided in *Figure 8*.

Clause 43.02-2 – Buildings and works provides a permit is required to construct a building or construct or carry out works. The schedule provides a permit is required for: a building height greater than 7.5 metres, if the total building footprint exceeds 300m² and if the slope of the land is greater than 15 percent.

The proposed dwelling will exceed 7.5 metres in height and as such a permit is required, the relevant decision guidelines are addressed in Section 5 of this submission.

ADVERTISED

This copied document is made available for the sole purpose of enabling its consideration and review as part of a planning process under the Planning and Environment Act 1987. The document must not be used for any purpose which may breach any copyright.

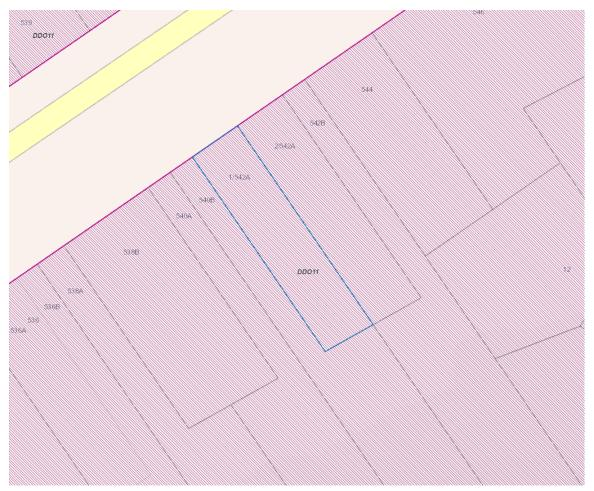


Figure 8 - Design and Development Overlay - (source - mapshare.vic.gov.au)

This copied document is made available for the sole purpose of enabling its consideration and review as part of a planning process under the Planning and Environment Act 1987. The document must not be environment any purpose which may breach any copyright.

Design and Development Overlay – Schedule 11 continued:

Schedule 11 to the Design and Development Overlay relates to Residential Development in Coastal Settlements and contains the following design objectives:

- To protect and manage the township character of coastal settlements.
- To ensure that the height and visual bulk of new development is compatible with the coastal neighbourhood setting.
- To ensure that new development is designed to minimise visual impacts on the natural landscape.
- To ensure that new development is visually and physically integrated with the site and surrounding landscape.
- To ensure that new development is sited and designed to be visually unobtrusive through and above the surrounding tree canopy when viewed from nearby streets, lakes, coastal areas, or other distant viewpoints.
- To protect the vegetated character of the landscape, particularly where it is a

- To ensure that the scale and character of existing development in areas fronting Marine Parade in Marlo and on the lake frontage at Newlands Arm is preserved and that any new development should be consistent with the prevailing development form and height to retain the existing character and view corridors.

visual and

dominant

feature.

- To ensure that the subdivision of land within the Newlands Arm Estate is consistent with the Newlands Arm Estate Restructure Plan, Version 7 (March 2017).

Printed 21/11/2024
Page 31 of 68

Erosion Management Overlay

The purpose of the Erosion Management Overlay is:

- To implement the Municipal Planning Strategy and the Planning Policy Framework.
- To protect areas prone to erosion, landslip, other land degradation or coastal processes by minimising land disturbance and inappropriate development.

An extract of the Erosion Management Overlay Map is provided in *Figure 9*.

Clause 44.01-2 provides a permit is required to construct a building or construct or carry out works. The schedule provides a permit is not required for the development of a dwelling however is required for earthworks that exceed 1 metre in depth. The proposed earthworks associated with the swimming pool will exceed 1 metre in depth and as such the relevant decision guidelines are addressed in Section 5.

A Geotechnical Risk Assessment Waiver is provided in *Appendix C*.

ADVERTISED

This copied document is made available for the sole purpose of enabling its consideration and review as part of a planning process under the Planning and Environment Act 1987. The document must not be used for any purpose which may breach any copyright.



Figure 9 – Erosion Management Overlay – (source - mapshare.vic.gov.au)

Aboriginal Cultural Heritage

Under the provisions of the *Aboriginal Heritage Act 2006* the subject site is recognised as being within an area of Aboriginal Cultural Heritage Sensitivity.

The development of a dwelling is an exempt activity, and as such a Cultural Heritage Management Plan is not required.

An extract of the Aboriginal Cultural Heritage Map is provided to the right in *Figure 10*.

ADVERTISED

This copied document is made available for the sole purpose of enabling its consideration and review as part of a planning process under the Planning and Environment Act 1987. The document must not be used for any purpose which may breach any copyright.



Figure 10 – Aboriginal Cultural Heritage Map – (source - mapshare.vic.gov.au)

This copied document is made available for the sole purpose of enabling its consideration and review as part of a planning process under the Planning and Environment Act 1987. The document must not be

5. PLANNING ASSESSMENT

This proposal has been assessed against the objectives and standards of applicable clauses of the East Gippsland Planning Scheme and it is considered that the proposed development is appropriate for the following reasons:

- The proposal meets the objectives of the Municipal Planning Strategy at Clause 02 and the Planning Policy Framework at Clause 10 providing for an appropriate residential dwelling that can be respectful of the existing surrounding development and the environment.
- The proposal will contribute to a high standard of environmental sustainability, urban design and amenity by designing a dwelling to meet the constraints of the land reducing any potential negative environmental implications as sought to achieve by the relevant clauses including Clause 02.03 and Clause 11.
- Clause 02.03-1 identifies Lake Tyers Beach as a coastal settlement. Lake Tyers Beach is a beautiful coastal community with rich environmental features, attracting both permanent residents and tourists.
- The proposed dwelling will connect to all available services and infrastructure including reticulated water, sewerage,

electricity, telecommunications alto a foliany purpose which each one which each

- Clause 13.04-25 requires consideration of erosion and landslip. The subject site and proposed development are within an area identified as being susceptible to erosion. Earthworks exceeding one metre in depth will be required for the proposed swimming pool. All preventative measures will be undertaken during the construction phase to ensure no erosion hazards occur. A Geotechnical Risk Assessment Waiver is contained in *Appendix C*.
- The proposal meets the objectives of **Clause 16** by providing an additional dwelling within an existing, mostly developed general residential area that will in turn support housing for the community.
- Clauses 02.03-3, 13.01-15 and 44.06 require consideration of bushfire hazards and implications as a result of any proposed development. A Bushfire Management Report is provided in Appendix D which concludes the subject site can achieve a BAL12.5 rating. The proposed dwelling will be constructed to the requirements of the BAL12.5 rating. All approved bushfire protection measures have been incorporated into the proposal including defendable space for the entire allotment and a 2,500 litre water tank is to be located

- boundary. Clause 44.06-4 provides the application must meet the requirements of Clause 53.02. All of the approved measures set out in Clause 53.02-3 have been incorporated into the proposal and it is concluded the risks can be reduced to an acceptable level.
- The proposal is consistent with the decision guidelines of the Design and Development Overlay at Clause 43.02-6 which seeks to identify areas which are affected by specific requirements relating to the design and built form of new development.
- The proposed dwelling will result in an appropriate development that will be used for residential purposes that is not inconsistent with the surrounding residential development. The proposed development will not be visually obtrusive and will be appropriately setback from the Lake Tyers Beach Road.
- The subject site and proposed development are located approximately 170 metres north of Lake Tyers Beach. The proposed development is unlikely to be visible from the water, particularly given the existing dense vegetation south of the site within the foreshore reserve and the existing residential development surrounding.

This copied document is made available for the sole purpose of enabling its consideration and review as part of a planning process under the Planning and Environment Act 1987. The document must not be

- The proposed colours of the dwelling have been selected to ensure the development is not visually obtrusive and will be well integrated with the surrounding development and environment. The proposed colours are low reflective and muted in toning. A visual description of the proposed colours is provided within the development plans and in Section 3 of this submission.
- The area contains dwellings and associated buildings of various styles and heights.
- The proposal does not contravene any condition set out in the restrictive covenant AG337022M registered on title.
- **Schedule 11** refers to residential development in coastal settlements.
- The application is seeking approval for the development of a double storey dwelling. The dwelling will exceed 7.5 metres high, however the roof form of the proposed development will be below the prevailing tree canopy. No additional planting is proposed particularly given the bushfire hazards associated with the Earthworks will be required for the proposed swimming pool and will exceed 1 metre in depth. No vegetation is required to be removed.
- The proposal is consistent with the decision guidelines of the Erosion Management

- protect areas prone to erosion, landslip, other land degradation.
- The proposal requires earthworks that will exceed 1 metre in depth to facilitate the proposed development of a swimming pool. Disturbed ground will be appropriately battered and stabilised by the pool structure.
- Access to the site is existing directly from Lake Tyers Beach Road and will be upgraded to concrete as identified on the proposed development plans.
- A Geotechnical Risk Assessment waiver is contained in *Appendix C* that concludes the proposal is unlikely to contribute or cause additional erosion hazards. recommended that silt fences be placed during earthworks on the downslope side of works to protect downstream assets.
- This submission has addressed the decision guidelines of Clause 65, and the proposed development supports orderly planning of the area whilst taking into consideration the potential effect on the environment, human health and the amenity of the area.
- Access to the site is existing and will be upgraded as indicated on the proposed development plans, there will be no negative impact on the existing road network. The increased traffic as a result of

- Overlay at Clause 44.01 which used of any purpose pyblichamay white of tangenerate ight negative impact on the existing road network.
 - There are no factors of this proposal that are likely to cause or contribute to land degradation, salinity or reduce water quality.

6. CONCLUSION

This submission is in support of a planning permit application for the development of a dwelling at 1/542 Lake Tyers Beach Road, Lake Tyers.

The relevant provisions of the East Gippsland Planning Scheme have been addressed and it has been ascertained that the proposed development is appropriate in this location. It is requested that the proposal be supported for the following reasons:

- The proposal is consistent with the objectives and strategies outlined in the Municipal Planning Strategy and the Planning Policy Framework.
- The proposal is consistent with the objectives of the Bushfire Management Overlay, Design and Development Overlay and the Erosion Management Overlay.
- The risks associated with erosion and bushfire can be reduced to an acceptable level.
- The design of the proposal is in keeping with the existing character of the area.

It is requested that a planning permit be granted for this development.

Development Solutions Victoria

ADVERTISED

This copied document is made available for the sole purpose of enabling its consideration and review as part of a planning process under the Planning and Environment Act 1987. The document must not be used for any purpose which may breach any copyright.

Disclaimer:

This document has been prepared for planning permit application purposes only. The report has been made with careful consideration and with the best information available to Development Solutions Victoria Pty Ltd at the time.

No component of this document is to be reproduced for any purpose without prior written consent of Development Solutions Victoria Pty Ltd.

This copied document is made available for the sole purpose of enabling its consideration and review as part of a planning process under the Planning and Environment Act 1987. The document must not be used for any purpose which may breach any copyright.

Australia



Euca Planning

Bushfire Specialists



Bushfire Planning Report Version 1.1 (Including Bushfire Management Statement)

Lot 1 PS802736

1/542A Lake Tyers Beach Road

Lake Tyers Beach 3909

Traditionally the land of Gunaikurnai People

November 1st, 2024

This copied document is made available for the sole purpose of enabling its consideration and review as part of a planning process under the Planning and Environment Act 1987. The document must not be used for any purpose which may breach any copyright.

PO Box 570, Warragul 3820.

Director & Principal Consultant: Deanne Smith

Qualifications/Accreditations:

- Masters of Planning (Professional) Deakin University
- Postgraduate Diploma in Bushfire Planning and Management The University of Melbourne (2017)
 - Graduate Diploma of Applied Science (Agricultural Studies) Charles Sturt
 University
 - Graduate Certificate in Public Sector Management Flinders University
 - Bachelor of Science University of Melbourne (1996)
 Memberships
 - Member of Planning Institute of Australia (MPIA)
 - Corporate Bronze Member of Fire Protection Association of Australia

Acknowledgement of Country

Euca Planning would like to acknowledge the Gurnaikurnai people as the Traditional owners of the unceded land that we conduct our business on. We pay our Respects to their Elders past, present, and future.

Disclaimer

This report has been made with careful consideration and with the best information available to Euca Planning Pty Ltd at the time of writing. Before relying on information in this report, users should evaluate the accuracy, completeness and relevance of the information provided for their purposes. Euca Planning Pty Ltd do not guarantee that it is without flaw or omission of any kind and therefore disclaim all ability for any error, loss or other consequence that may arise from you relying on any information in this report.

Requirements detailed in this document do not guarantee survival of the buildings or the occupants. The client is strongly encouraged to develop and practice a bushfire survival plan.

Information and assistance including a template for a Bushfire Survival Plan is provided as part of the 'Fire Ready Kit' available through the CFA website at www.cfa.vic.gov.au or through your local CFA Regional office.

Conditions of Use

No component of this report is to be reproduced for any purpose without the prior written consent of a Director of Euca Planning Pty Ltd. The copyright and intellectual property rights of Euca Planning Pty Ltd extends to the data, ideas, methodologies, calculation procedures and conclusions presented in this report and must not be used without authorisation in writing from Euca Planning Pty Ltd.

Version Control

	Name	Date Completed	Comments
Field Assessment	Courtney Campbell	16 October 2024	
Mapping	Deanne Smith	31 October 2024	
Draft	Charisma Langbid	27 September 2024	
Final	Deanne Smith	1 November 2024	
Revision	Deanne Smith	18 November 2024	Remove drafting notes

This copied document is made available for the sole purpose of enabling its consideration and review as part of a planning process under the Planning and Environment Act 1987. The document must not be used for any purpose which may breach any copyright.

Table of Contents

Executive Summary	4
1.0 Introduction	5
1.1 Application Details	5
1.2 Site Description	5
1.3 Site Location	6
2.0 Planning Policy Framework	7
2.1 Planning Policy Framework	7
2.2 Planning Policy Framework Assessment	10
2.2.1 Objective	10
2.2.2 Application	10
2.2.3 Strategies	10
2.2.4 Policy Guidelines	15
3.0 Bushfire Hazard Site Assessment	16
3.1 Vegetation	16
3.2 Topography	19
3.3 Separation and Bushfire Attack Level for the Proposed Development	20
Table 1 – BAL Assessment (without creation of defendable space)	20
Table 2 – BAL determination – with implementation of defendable space for of Table 1 to Clause 53.02 (BAL12.5)	
4.0 Bushfire Management Plan	21
4.1 Proposed Planning Permit Conditions	21
4.2 Design Response Against Clause 53.02	21
Table 3 – Relevant Subclauses	21
5.0 References	23
6.0 Appendices	24
Appendix One – Bushfire Management Plan	24
Appendix Two – Flamesol Calculations	25

This copied document is made available for the sole purpose of enabling its consideration and review as part of a planning process under the Planning and Environment Act 1987. The document must not be used for any purpose which may breach any copyright.

Executive Summary

This report has been prepared to accompany a planning permit application for a development of a dwelling at 1/542A Lake Tyers Beach Road Lake Tyers Beach. The site is within the Bushfire Management Overlay (BMO) and is required to demonstrate that the development has regard for the surrounding bushfire hazards.

This report presents a comprehensive assessment of the hazards and suggests mitigation measures to improve the protection of life and property for the development of a dwelling at 1/542A Lake Tyers Beach Road Lake Tyers Beach. The site is within the General Residential Zone (GRZ) and as such can elect to undertake a Pathway 1 application to meet the objectives and approval measures of Clause 53.02 of the East Gippsland Shire Planning Scheme.

This report includes the following components:

- A **Clause 13.02-1S assessment** considering the intent of the East Gippsland Planning Scheme.
- A **Bushfire Hazard Site Assessment** considering localised hazards, defendable space and the bushfire attack level.
- A Bushfire Management Statement detailing the design response to the relevant approval measures in Clause 53.02 from the East Gippsland Planning Scheme.
- The **Bushfire Management Plan** that responds to the site and the proposed development, including the standard CFA permit conditions.

The development site is located in the township area of the Lake Tyers Beach. The proposed development is on a lot that is vacant. The immediate surrounds of the development area can be classified as scrub, woodland and low threat vegetation. The Bushfire Management Statement demonstrates that the defendable space objectives can be met for a site classification with a BAL of 12.5. Water supply will be provided; and access for emergency services vehicles will be available from Lake Tyers Beach Road.

Due to the proximity to scrub the proposed development is expected to be affected by minimal ember attack and radiant heat in the event of a bushfire. Achieving a separation of Column A and BAL of 12.5 is deemed appropriate considering the distance that can be established from the vegetation. The siting of the proposal achieves the best separation from the hazard.

The site can meet the approval measures within Clause 53.02 for a separation from the hazard of Column A, BAL of 12.5 based on an FFDI of 100 and a flame temperature of 1090K.

This copied document is made available for the sole purpose of enabling its consideration and review as part of a planning process under the Planning and Environment Act 1987. The document must not be used for any purpose which may breach any copyright.

1.0 Introduction

This Bushfire Planning Report has been prepared to enable the applicant to respond to the requirements of Clause 44.06 Bushfire Management Overlay (BMO) (known form this point on as Clause 44.06), and in accordance with the application requirements of Clause 53.02 – Bushfire Protection: Planning Requirements (known from this point on as 53.02.

The statement contains these components:

- A Clause 13.02-1S assessment considering the intent of the East Gippsland Planning Scheme.
- A bushfire hazard site assessment including a plan that describes the bushfire
 hazard within 150 metres of the proposed development. The description of the
 hazard has been prepared in accordance with Section 2.2.3 to 2.2.5 of
 AS3959:2018 Construction of buildings in bushfire prone areas (Standards
 Australia) and is supported by photographs to assist in describing the bushfire
 hazard.
- A **bushfire management statement (BMS)** describing how the proposed development responds to the requirements of Clause 44.06 and 53.02.
- A **bushfire management plan (BMP)** that responds to the site and the proposed development, including the standard CFA permit conditions.

1.1 Application Details

Municipality	East Gippsland	
Title description	Lot 1 PS802736	
Overlays	Bushfire Management Overlay (BMO)	
	Design and Development Overlay – Schedule 11 (DDO11)	
	Erosion Management Overlay Schedule (EMO)	
Zoning	General Residential Zone – Schedule 1 (GRZ1)	

1.2 Site Description

Site shape	Irregular Rectangle	
Site Dimensions	The property has a road frontage to Lake Tyers Beach	
	Road of approximately 10 metres and a property depth of	
	approximately 44 metres.	
Site area	Approximately 449m ²	
Existing use and siting of	Vacant site near coastal reserve	
buildings and works on and near	Developed sites adjacent	
the land		
Existing vehicle arrangements	From Lake Tyers Beach Road	
Nearest fire hydrant	Lake Tyers Beach Road	
Private bushfire shelter	Not proposed	
Any other site features relevant	Scattered vegetation throughout the settlement, coastal	
to bushfire risk	reserve	

This copied document is made available for the sole purpose of enabling its consideration and review as part of a planning process under the Planning and Environment Act 1987. The document must not be used for any purpose which may breach any copyright.

1.3 Site Location



Figure One – Property Location – identified with the blue dashes central to the map (VicPlan, 2024)



Figure Two - Property Location - 1/542A Lake Tyers Beach Road Lake Tyers Beach (Vicplan, 2024)

This copied document is made available for the sole purpose of enabling its consideration and review as part of a planning process under the Planning and Environment Act 1987. The document must not be used for any purpose which may breach any copyright.

2.0 Planning Policy Framework

2.1 Planning Policy Framework

Clause 71.02-3 (integrated decision making) of the Planning Scheme has been recently amended and provides that:

Planning authorities and responsible authorities should endeavour to integrate the range of policies relevant to the issues to be determined and balance conflicting objectives in favour of net community benefit and sustainable development for the benefit of present and future generations. However in bushfire affected areas, planning authorities and responsible authorities must prioritise the protection of human life over all other policy considerations.

Clause 13.02-1S (Bushfire) of the Planning Scheme applies to all decision making and seeks to:

To strengthen the resilience of settlements and communities to bushfire through **risk-based planning** that prioritises the protection of human life. **[Emphasis added]**

Clause 13.02-1S includes a number of strategies to achieve that objective. Broadly these strategies include:

- prioritising the protection of human life;
- requiring a robust assessment of the bushfire hazard and risk assessment before any strategic or statutory decision is made; and
- directing population growth and new settlements to low risk locations.

Importantly in relation to the protection of human life, clause 13.02-1S includes the following requirements:

Give priority to the protection of human life by:

- Prioritising the protection of human life over all other policy considerations.
- Directing population growth and development to low risk locations and ensuring the availability of, and safe access to, areas where human life can be better protected from the effects of bushfire.
- Reducing the vulnerability of communities to bushfire through the consideration of bushfire risk in decision-making at all stages of the planning process.

In relation to Bushfire hazard identification and assessment, clause 13.02-1S includes the following relevant requirements:

<u>Identify bushfire hazard and undertake appropriate risk assessment by:</u>

 Applying the best available science to identify vegetation, topographic and climatic conditions that create a bushfire hazard.

This copied document is made available for the sole purpose of enabling its consideration and review as part of a planning process under the Planning and

- Considering the best available information about bushfire hazard. The document must not be used for any purpose which may breach any copyright.

 Building Act 1993 or regulations made under that Act.
- Considering and assessing the bushfire hazard on the basis of:
 - Landscape conditions meaning conditions in the landscape within 20 kilometres (and potentially up to 75 kilometres) of a site;
 - Local conditions meaning conditions in the area within approximately 1 kilometre of a site;
 - Neighbourhood conditions meaning conditions in the area within 400 metres of a site; and
 - o The site for the development.
- Consulting with emergency management agencies and the relevant fire authority early in the process to receive their recommendations and implement appropriate bushfire protection measures.
- Ensuring that strategic planning documents, planning scheme amendments, planning permit applications and development plan approvals properly assess bushfire risk and include appropriate bushfire protection measures.
- Not approving development where a landowner or proponent has not satisfactorily demonstrated that the relevant policies have been addressed, performance measures satisfied or bushfire protection measures can be adequately implemented.

Importantly in relation to settlement planning, clause 13.02-1S includes the following requirements:

<u>Plan to strengthen the resilience of settlements and communities and prioritise protection of human life by:</u>

- Directing population growth and development to low risk locations, being those locations assessed as having a radiant heat flux of less than 12.5 kilowatts/square metres under AS 3959-2009 Construction of Buildings in Bushfire-prone Areas (Standards Australia, 2009).
- Ensuring the availability of, and safe access to, areas assessed as a BAL-LOW rating under AS 3959-2009 Construction of Buildings in Bushfireprone Areas (Standards Australia, 2009) where human life can be better protected from the effects of bushfire.
- Ensuring the bushfire risk to existing and future residents, property and community infrastructure will not increase as a result of future land use and development.
- Achieving no net increase in risk to existing and future residents, property and community infrastructure, through the implementation of bushfire protection measures and where possible reduce bushfire risk overall.
- Assessing and addressing the bushfire hazard posed to the settlement

This copied document is made available for the sole purpose of enabling its consideration and review as part of a planning process under the Planning and

and the likely bushfire behaviour it will produce at a language. The document must not be settlement, local, neighborhood and site scale, including the potential for neighborhood-scale destruction.

- Assessing alternative low risk locations for settlement growth on a regional, municipal, settlement, local and neighborhood basis.
- Not approving any strategic planning document, local planning policy, or planning scheme amendment that will result in the introduction or intensification of development in an area that has, or will on completion have, more than a BAL-12.5 rating under AS 3959-2009.

In relation to use and development control in a Bushfire Prone area, clause 13.02-15 includes the following relevant requirements:

Use and development control in a Bushfire Prone Area In a bushfire prone area designated in accordance with regulations made under the Building Act 1993, bushfire risk should be considered when assessing planning applications for the following uses and development:
... Accommodation

When assessing a planning permit application for the above uses and development:

- Consider the risk of bushfire to people, property and community infrastructure.
- Require the implementation of appropriate bushfire protection measures to address the identified bushfire risk.
- Ensure new development can implement bushfire protection measures without unacceptable biodiversity impacts.

When these strategies are read together it is clear that any future development would be required to provide a considered assessment of the bushfire risk. As such, the development must ensure it responds to bushfire risk. The purpose of this report is to undertake such an assessment for the site including an assessment of the likely fire behaviour and the risk to future residents. It is acknowledged that this site is subject to the Bushfire Management Overlay and Parts 3 to 5 of this report specifically address the application requirements of Clause 44.06 and 53.02 of the East Gippsland Planning Scheme.

In the context of strategic planning decisions, these strategies need to be read as on balance and consider the 'net increase in risk to existing and future residents'. As it relates to the objectives at Clause 13.02-1S of the Planning Scheme, it is necessary to ensure that the protection of human life is prioritised when decisions are made. However, the strategies listed at Clause 13.02-1S in the Planning Scheme are not 'mandatory requirements' and it is not necessary to 'tick every box'. It is more important to ensure that decisions are consistent with the State policy objectives and build resilient communities.

This copied document is made available for the sole purpose of enabling its consideration and review as part of a planning process under the Planning and Environment Act 1987. The document must not be used for any purpose which may breach any copyright.

2.2 Planning Policy Framework Assessment

2.2.1 Objective

Clause 13.02-1S seeks to 'strengthen the resilience of settlements and communities to bushfire through risk-based planning that prioritises the protection of human life'.

2.2.2 Application

The policy must be applied to all planning and decision making under the Planning and Environment Act 1987 relating to land which is within a designated bushfire prone area; or subject to a Bushfire Management Overlay.

Bushfire Prone Area and Bushfire Management Overlay

The planning proposal area is included in the Bushfire Prone Area (BPA). As described in Planning Advisory Note 46 (2013), the BPA is a building regulation tool that identifies where moderate bushfire hazard can be expected. It applies to areas subject to the BMO, and to areas that experience a lower head fire intensity modelled to be between 4,000kW/m and 30,000kW/m. This level of hazard informs areas declared as bushfire prone in the building system. Areas at the upper end of the bushfire intensity range (that is 28,000kW/m and above and referred to as BHL1b) are considered, where appropriate, for applying the BMO based on the advice of the relevant fire authority. The land is contained in the BMO. The entire planning proposal site is subject to the BPA and the BMO. The greater area in Lake Tyers Beach is also in the BPA and BMO reflecting the moderate to high bushfire hazard that can be expected from the vegetation connecting to and distributed within the residential area.

In December 2017, Clause 13.02-1S of the East Gippsland Planning Scheme was amended to specifically refer to Bushfire Prone Areas and to strengthen the consideration of bushfire risk in all planning decisions. As the site is fully contained within the Bushfire Prone Area, the minimum level of construction for all dwellings is BAL 12.5, and this bushfire risk must be considered.

2.2.3 Strategies

Protection of human life

Give priority to the protection of human life by:	Response
Prioritising the protection of human life over all other policy considerations	 This proposal provides for a development of a dwelling that responds to the risk of bushfire through siting and construction. The proposal can be undertaken in a manner that provide safety to the residents
Directing population growth and development to low risk locations and ensuring the availability of, and safe	- The lot has existed for many years and is part of an estate with many lots containing established dwellings.

This copied document is made available for the sole purpose of enabling its consideration and review as part of a planning process under the Planning and Environment Act of 287, The document must not be

access to, areas where human life can be	Environment Act 1987. The document must not be
better protected from the effects of	used for any copyright.
bushfire.	sited in an area of the site that is
	substantially cleared.
	- The overall design can respond to the
	public land by setback from the
	boundaries and establishment of
	defendable space between the
	dwelling and the boundary.
	- The existing road network facilitates
	safe egress.
	- Access and egress are facilitated in
	two directions.
Reducing the vulnerability of	- An application to develop land needs
communities to bushfire through the	to articulate how the design responds
consideration of bushfire risk in decision-	to the identified bushfire risk.
making at all stages of the planning	- The dwelling has been designed and
process.	sited to respond to bushfire with the
	assessment of the bushfire risk being
	undertaken to ensure the dwelling
	maximises the separation from the
	hazard and achieves a radiant heat
	exposure no greater than 12.5kW/m².

Bushfire hazard identification and assessment

Identify bushfire hazard and undertake appropriate risk	Response	
Applying the best available science to identify vegetation, topographic and climatic conditions that create a bushfire hazard.	 The East Gippsland Planning Scheme relies on the planning proposal to respond to bushfire based on current assessment methods. Clauses 13.02-15, 44.06 and 53.02 are to be considered for proposal. Clause 71.02-3 Integrated Decision Making strengthens the importance of bushfire planning as an appropriate tool to reconcile potential conflicts in design and vision. The assessment method aligns with AS3959-2018 and is provided in this report (see Section 4). 	
Considering the best available information about bushfire hazard including the map of designated bushfire prone areas prepared under the Building Act 1993 or regulations made under that Act.	 Consistent with the revised Clause 13.02-1S, the planning proposal responds to the Bushfire Prone Area and the Bushfire Management Overlay. This report demonstrates that sufficient setbacks from the vegetation can be achieved to meet Column A of Table 1 of Clause 53.02, which is an appropriate benchmark for this development. Detailed design and consideration of the 	

This copied document is made available for the sole purpose of enabling its consideration and review as part of a planning process under the Planning and development application is reinforced by the must not be preliminary planning or awings.

Applying the Bushfire
Management Overlay in planning
schemes to areas where the
extent of vegetation can create an
extreme bushfire hazard

The BMO does apply to this land recognising that the land is in an area of high bushfire hazard. The BMO is addressed in Sections 3 to 5 of this report.

Considering and assessing the bushfire hazard on the basis of:

- Landscape conditions meaning the conditions in
 the landscape within 20
 kilometres and potentially
 up to 75 kilometres from
 a site;
- Local conditions meaning conditions in the
 area within approximately
 1 kilometre from a site;
- Neighbourhood conditions - meaning conditions in the area within 400 metres of a site: and.
- The site for the development

- An assessment of Clause 13.02 is provided in Section 3.0 of this report.
- As it is a dwelling in an established area the site conditions are considered through the Bushfire Hazard Site Assessment.
- The landscape considerations show that BAL12.5 is sufficient in this neighbourhood with limited fire runs.
- The neighbourhood is well managed with two Council managed reserves and small housing lots. Falling within the 400 metres. Coastal beach is to the south.



 Within 1km there is a grassland break to the broader northern forest. Fire direction is likely from the south-west with shelter being sought adjacent the lake.



This copied document is made available for the sole purpose of enabling its consideration and review as part of a planning process under the Planning and Environment Act 1987. The document must not be used for any purpose which may breach any copyright.

It is expected that this development would be Consulting with emergency referred to CFA for consideration as it is in the management agencies and the relevant fire authority early in the Bushfire Management Overlay. process to receive their recommendations and implement appropriate bushfire protection measures. Ensuring that strategic planning The content of this report provides a solid documents, planning scheme foundation for the design and subsequent approval of the planning proposal, with amendments, planning permit applications and development regard to bushfire risk. plan approvals properly assess Assessing the site-based bushfire risk and bushfire risk and include including appropriate bushfire protection appropriate bushfire protection measures (e.g. managed land, BALs, measures separation from the hazard) enables the achievement of the direction of the Planning Not approving development This element of the revised Clause 13.02-1S is where a landowner or proponent the most important element and empowers has not satisfactorily the Responsible Authority to not approve a demonstrated that the relevant permit application until it is satisfied with the policies have been addressed, bushfire protection measures being performance measures satisfied, implemented. or bushfire protection measures This report demonstrates that the risk of

Settlement Planning

can be adequately implemented.

Plan to strengthen the resilience of settlements and communities and prioritise protection of human life by:	Response
Directing population growth and development to low-risk locations, being those locations assessed as having a radiant heat flux of less than 12.5 kilowatts/square metres under AS3959-2018 Construction of Buildings in Bushfire-prone Areas (Standards Australia, 2009).	 The building has a siting that has been assessed as having a radiant heat flux of less than 12.5kW/m² under AS3959- 2018.
Ensuring the availability of, and safe access to, areas assessed as a BAL-LOW rating under AS3959-2018 Construction of Buildings in Bushfire-prone Areas (Standards Australia, 2009) where human life can be better protected from the effects of bushfire	 The nature of the settlement of Lake Tyers Beach, provides ready access with a 5 minute drive to areas of the protection in Lake Tyers, but better protection (BAL-LOW) is a short drive to Lakes Entrance prior to a westerly fire occurring.
Ensuring the bushfire risk to existing and future residents, property and	The establishment and maintenance of defendable space will accompany

bushfire should not be a reason for refusal.

This copied document is made available for the sole purpose of enabling its consideration and review as part of a planning process under the Planning and Environment Act 1987, The document must not be

	Environment Act 1007 The decrement must not be
community infrastructure will not increase as a result of future land use and	Environment Act 1987, The document must not be used for any purpose which may breach any copyright.
development.	
Achieving no net increase in risk to existing and future residents, property and community infrastructure, through the implementation of bushfire protection measures and where possible reduce bushfire risk overall.	The proposed building and works will implement the current regulations pertaining to bushfire construction. This measure has been implemented in the design of the building and will be carried out through to the completion of the building.
Assessing and addressing the bushfire hazard posed to the settlement and the likely bushfire behaviour it will produce at a landscape, settlement, local, neighbourhood and site scale, including the potential for neighbourhood-scale destruction.	 An assessment is provided in Section 3.0 and 4.0 of this report. As it is a dwelling in the BMO on the Lake Tyers Beach two scales of consideration are applied: Landscape conditions and site conditions. The site conditions are best considered through the Bushfire Hazard Site Assessment methodology.
Assessing alternative low risk locations for settlement growth on a regional, municipal, settlement, local and neighbourhood basis.	- The proposed single dwelling is in a vacant lot in an established General residential area.
Not approving any strategic planning document, local planning policy, or planning scheme amendment that will result in the introduction or intensification of development in an area that has, or will on completion have, more than a BAL-12.5 rating under AS3959-2018.	- The proposal is a statutory planning application only.

Areas of high biodiversity conservation value

Ensure settlement growth and development approvals can implement bushfire protection measures without unacceptable biodiversity impacts by discouraging settlement growth and development in bushfire affected areas that are of high biodiversity conservation value.

Assessment of the development

No vegetation removal is required

Use and development control in a Bushfire Prone Area

In a bushfire prone area designated in accordance with regulations made under the Building Act 1993, bushfire risk should be considered when assessing planning applications for accommodation.

This copied document is made available for the sole purpose of enabling its consideration and review as part of a planning process under the Planning and

Assessment of the proposal's response: As the proposal is to develop a dwelling, document must not be 'dwelling' is a nested term in the 'single dwelling' of Clause 13.02-15 is yellevant.

When assessing a planning permit	Response
application for the above uses and development:	
Consider the risk of bushfire to people, property and community infrastructure.	Consistent with Clause 13.02-1S, Clause 53.02 of the Scheme has been used as a guide and is supported by a landscape analysis that demonstrates that the risk to people, property and the asset can be appropriately mitigated by its inherent design features in this specific location – specifically siting, separation from the hazard, building construction, and defendable space.
Require the implementation of appropriate bushfire protection measures to address the identified bushfire risk.	The development provides a siting that achieves Column A separation from the hazard in all directions, and the design of the dwelling is in accordance with BAL12.5 of AS3959.
Ensure new development can implement bushfire protection measures without unacceptable biodiversity impacts.	No vegetation is proposed for removal

2.2.4 Policy Guidelines

Planning must consider as relevant:	Response
Any relevant approved State, regional and	Fire prevention measures of the East
municipal fire prevention plan.	Gippsland Shire Municipal Fire Prevention
	Plan ensure the roadsides and the fire
	breaks in the area are managed.
	Management of the public land occurs as
	part of the township protection.
AS3959-2018 Construction of Buildings in	This is relevant through the derivation of
Bushfire-prone Areas (Standards Australia,	Bushfire Attack Levels, and is considered
2009).	when referring to BAL12.5.
Building in bushfire-prone areas - CSIRO &	This is the handbook to AS3959 and does
Standards Australia (SAA HB36-1993, May	not need to be considered directly by the
1993).	planning proposal. 2018 is the current
	standard
Any Bushfire Prone Area map prepared	The updated Bushfire Prone Area map has
under the Building Act 1993 or regulations	been considered in this report.
made under that Act.	

This copied document is made available for the sole purpose of enabling its consideration and review as part of a planning process under the Planning and Environment Act 1987. The document must not be

3.0 Bushfire Hazard Site Assessment for any purpose which may breach any copyright.

The Bushfire Hazard Site Assessment (Figure Four) includes a plan that describes the bushfire hazard within 150 metres of the proposed development. The description of the hazard is prepared in accordance with AS3959:2018 Construction of buildings in bushfire prone areas (Standards Australia) excluding paragraph (a) of section 2.2.3.2 (Vegetation exclusions).



Figure Three - Bushfire Hazard Site Assessment

3.1 Vegetation

The vegetation in the broader landscape is woodland, grassland and scrub (see Figure 4).

This copied document is made available for the sole purpose of enabling its consideration and review as part of a planning process under the Planning and



Figure Four – NatureKit Map of surrounds with subject site central to the image with orange dot showing, Lowland Forests (pale orange), Coastal Scrubs Grasslands and Woodlands (blue), Rainforests (black), Salt-tolerant and/or succulent Shrublands (blue/grey), Heathlands (red) and Damp Forest (green) (Naturekit, 2024)

The vegetation within the 150-metre assessment area was classified according to AS3959:2018, Technical Guide: Planning Permit Applications Bushfire Management Overlay (i.e DELWP 2017) and the Overall Fuel Hazard Assessment Guide (DSE, 2010). The Standard AS3959 approach uses a generalised description of vegetation based on the AUSLIG Australian Natural Resources Atlas" No.7 Native Vegetation classification system. According to this method, vegetation can be classified into seven categories. Each category indicates a particular type of fire behaviour and these categories or classifications are then used to determine bushfire intensity.

Vegetation Classification: Woodland

AS3959:2018 Definition:

Woodland—Trees 10-30 m high; 10-30% foliage cover dominated by eucalypts; understorey or low trees to tall shrubs typically dominated by Acacia, Callitris or Casuarina.



Site Description:

The site has a woodland reserve that is on flat land approximately 80 metres north.

Image – Typical Woodland as it abuts the dwellings to the north

This copied document is made available for the sole purpose of enabling its consideration and review as part of a planning process under the Planning and Environment Act 1987. The document must not be used for any purpose which may breach any copyright.

Vegetation Classification: Scrub

AS3959:2018 Definition:

Open scrub – Shrubs greater than 2 m high; 10-30% foliage cover with a mixed species composition.

Site Description:

The site has scrub in the south approximately 64 metres from the dwelling. The scrub is flat then has a steep slope of up to 30 degrees before reaching the flat sands.





Image – Scrub in the coastal reserve to the south

Vegetation Classification: Excludable and Low threat vegetation

AS3959:2018 Definition:

2.2.3.2 Exclusions – Low threat vegetation and non-vegetated areas

The following vegetation shall be excluded from a BAL assessment:

- a. Vegetation of any type that is more than 100 m from the site
- b. Single areas of vegetation less than 1 ha in area and not within 100 m of other areas of vegetation being classified vegetation.
- c. Multiple areas of vegetation less than 0.25 ha in area and not within 20 m of the site, or each other or of other areas of vegetation being classified vegetation.
- d. Strips of vegetation less than 20 m in width (measured perpendicular to the elevation exposed to the strip of vegetation) regardless of length and not within 20 m of the site or each other, or other areas of vegetation being classified vegetation.
- e. Non-vegetated areas, that is, areas permanently cleared of vegetation, including waterways, exposed beaches, roads, footpaths, buildings and rocky outcrops.
- f. Vegetation regarded as low threat due to factors such as flammability, moisture content or fuel load. This includes grassland managed in a minimal fuel condition, mangroves and other saline wetlands, maintained lawns, gold courses (such as playing areas and fairways), maintained public reserves and parklands, sporting fields, vineyards, orchards, banana plantations, market gardens (and other non-curing crops), cultivated gardens, commercial nurseries, nature strips and windbreaks.

This copied document is made available for the sole purpose of enabling its consideration and review as part of a planning process under the Planning and Environment Act 1987. The document must not be

NOTES:

- 1. Minimal fuel condition means there is insufficient fuel available to significantly breach any copyright. increase the severity of the bushfire attack (recognizable as short-cropped grass for example, to a nominal height of 100 mm).
- 2. A windbreak is considered a single row of trees used as a screen or to reduce the effect of wind on the leeward side of the trees.

Site Description

The proposed dwelling has low threat vegetation located in all directions. The development of many homes with defendable space conditions is leading to the situation. There is a mown break between settlement and the coastal scrub.



Images – Low threat veg (cl.2.2.3.2(f)), mown southern grassbreak and adjacent developed property

3.2 Topography

The topography of the site and the surrounding is area is characterised by the flat development area and the steep coastal drop.



Figure Five – Topography of area around the site (VicPlan, 2024)

This copied document is made available for the sole purpose of enabling its consideration and review as part of a planning process under the Planning and Environment Act 1987. The document must not be used for the Proposed Development used for any purpose which may breach any copyright.

The bushfire attack level (BAL) is a means of measuring the severity of a building's potential exposure to ember attack, radiant heat and direct flame contact, using increments of radiant heat expressed in kilowatts per meter squared. The BAL is also the basis for establishing the requirements for construction to improve protection of building elements from attack by bushfire. The maximum separation from the hazard determines siting, and all attempts should be made to derive the greatest separation.

The highest BAL determines the construction requirements for the dwelling. A reduction of one BAL level may be applied if facades of the house are shielded from the bushfire hazard. The BAL for this site has been calculated using a Forest Fire Danger Index (FFDI) of 100 and a Flame Temperature of 1090K. These parameters are in accordance with the risk parameters set in Clause 53.02.

Table 1 – BAL Assessment (without creation of defendable space)

Orientation	Classified veget ation	tSlope under classifiable vegetation		Separation from the hazard achieved
North	Woodland	Flat	80 metres	Column A BAL12.5
East	Low threat vegetation	Not applicable	Not applicable	Table 1 BAL12.5
South	Scrub	30 degrees downslope	64 metres	10kw/m2 (better than Column A)
West	Low threat vegetation	Not applicable	Not applicable	Table 1 BAL12.5

Table 2 – BAL determination – with implementation of defendable space for Column A of Table 1 to Clause 53.02 (BAL12.5)

Orientation	Highest threat vegetation	Slope under classifiable vegetation	Defendable space required
North	Woodland	Flat	33 metres
East	Low threat vegetation	Not applicable	50 metres or to the property boundary
South	Scrub	30 degrees downslope	56.5 metres (refer Appendix 2)
West	Low threat vegetation	Not applicable	50 metres or to the property boundary

The BAL determination has been made based on the following assumptions:

- The vegetation onsite will be managed to defendable space requirements.
- The adjacent lots contain existing dwellings are low threat vegetation.
- Given the presences of low threat vegetation, it is appropriate and achievable for the dwelling to meet the requirements of BAL12.5.

This copied document is made available for the sole purpose of enabling its consideration and review as part of a planning process under the Planning and Environment Act 1987. The document must not be used for any purpose which may breach any copyright.

4.0 Bushfire Management Plan

A Bushfire Management Plan is provided in Appendix One for endorsement with the planning permit.

4.1 Proposed Planning Permit Conditions

The following are the expected planning permit conditions.

- The Bushfire Management Plan [Ver.1 1/11/2024], included in the Bushfire Management Statement prepared by Euca Planning P/L, must be endorsed to form part of the permit and must not be altered unless otherwise agreed in writing by the CFA and the Responsible Authority
- The bushfire protection measures forming part of this permit or shown on the
 endorsed plans, including those relating to construction standards, defendable
 space, water supply and access, must be maintained to the satisfaction of the
 responsible authority on a continuing basis. This condition continues to have force
 and effect after the development authorised by this permit has been completed.

4.2 Design Response Against Clause 53.02

A selection of the sub clauses and associated objectives, approved measures (AM), alternative measures (AltM) and decision guidelines applies to this application. Table 3 details which clauses are relevant to this application and the following pages demonstrate how the requirements have been met for each relevant standard.

Table 3 - Relevant Subclauses

Clause	Approved Measure	Achieved	Justification
Clause 53.02-3 Dwelling in existing settlements – Bushfire protection objective	AM 1.1	Applicable	The siting of the dwelling is limited by the lot size and orientation. The dwelling is able to achieve its best defendable space by being located central to the lot. Emergency vehicles can easily access the dwelling and from Lake Tyers Beach Road.
	AM 1.2	Applicable	The dwelling is provided with the defendable space in accordance with Table 1 to Clause 53.02-5 and Table 6.
	AM 1.3	Applicable	The dwelling will be provided with a static water supply for property protection purposes specified in Table 4 to Clause 53.02-5, located at the front of the dwelling.
Clause 53.02-4.1 Landscape, siting and design objectives	AM 2.1	Not applicable	The dwelling is in an existing settlement as described in Clause 53.02.

This copied document is made available for the sole purpose of enabling its consideration and review as part of a planning process under the Planning and

			of a planning process under the	
	AM 2.2		rnnmentingts 1987 _{ex} isting documer Settlement goses which may breach 53.02.	nt must not be h any copyright.
	AM 2.3		The dwelling is in an existing settlement as described in Clause 53.02.	
Clause 53.02-	AM 3.1	Not applicable		
4.2 Defendable space and	AM 3.2	Not applicable		
construction objectives	AltM 3.3	Not applicable		
	AltM 3.4	Not applicable		
	AltM 3.5	Not applicable		
	AltM 3.6	Not applicable		
Clause 53.02-4.3 Water	AM 4.1	Applicable	The land is in a reticulated area.	
supply and	AM 4.2	Not applicable		
access objectives				
Clause 53.02-4.4	AM 5.1	Not applicable		
Subdivision objectives	AM 5.2	Not applicable		
	AM 5.3	Not applicable		
	AM 5.4	Not applicable		
	AltM 5.5	Not applicable		

Clause 53.02-3 Dwellings in existing settlements - Bushfire Protection objective

To specify bushfire design and construction measures for a single dwelling or alteration and extension to an existing dwelling that reduces the risk to life and property to an acceptable level.

Approved Measure	Requirement
AM 1.1	 A building is sited to ensure the site best achieves the following: The maximum separation distance between the building and the bushfire hazard The building is in close proximity to a public road Access can be provided to the building for emergency services vehicles.
	Response: The site is an existing lot in the coastal township of Lake Tyers Beach. The land is vacant and the proposed dwelling is to be located central to the lot to best achieve the maximum separation distance between the dwelling and the vegetation within the lot's constraints.
	Lake Tyers Beach Road is maintained road that provides movement through the area. Access can be provided to the dwelling for emergency vehicles from Lake Tyers Beach Road. Hydrants are in Lake Tyers Beach Road.
AM 1.2	A building provides the defendable space in accordance with Column A, B, C, D or E of Table 1 to Clause 53.02-3 and Table 6 to Clause 53.02-3. Adjoining land may be included as defendable space where there is a reasonable assurance that the land will remain or

This copied document is made available for the sole purpose of enabling its consideration and review as part of a planning process under the Planning and

continue to be managed in that condition as part of the defendable used for any purpose which may breach any copyright.

A building is constructed to the bushfire attack level:

- That corresponds to the defendable space provided in accordance with Table 1 to Clause 53.02-3, or
- The next lower bushfire attack level that corresponds to the defendable space provided in accordance with Table 1 to Clause 53.02-3 where all of the following apply:
- A private bushfire shelter (a Class 10c building within the meaning of the Building Regulations 2006) is constructed on the same land as the dwelling.
- A minimum bushfire attack level of BAL12.5 is provided in all circumstances.

Response: The land is vacant, and the dwelling can achieve BAL12.5. Flamesol calculations (Appendix Two) for the scrub in the south indicate the dwelling will be exposed to less than 12.5kW/m² and the adjacent land to the south can be relied on for defendable space.

AM 1.3

A building is provided with:

- A static water supply for firefighting and property protection purposes specified in Table 4 to Clause 53.02-3. The water supply may be in the same tank as other water supplies provided that a separate outlet is reserved for firefighting water supplies.
- Vehicle access that is designed and constructed as specified in Table 5 to Clause 53.02-3.

Response: The dwelling will be provided with a new static water supply by a concrete or metal water tank located forward of the dwelling that has a minimum of 2500 litres of water. Firefighting vehicles can access the property from Lake Tyers Beach Road and can access a hydrant within 120 metres of the dwelling (55 metres to the west outside 535-537 Lake Tyers Beach Road).

5.0 References

Standards Australia (2018) Construction of Buildings in Bushfire Prone Areas. Standards Australia, North Sydney, NSW.

The State of Victoria Department of Environment, Land, Water and Planning (2024) NatureKit.

The State of Victoria (2024) VicPlan

The State of Victoria Technical Guide: Planning Permit Applications Bushfire Management Overlay (DELWP 2017)

This copied document is made available for the sole purpose of enabling its consideration and review as part of a planning process under the Planning and Environment Act 1987. The document must not be used for any purpose which may breach any copyright.

6.0 Appendices

Appendix One – Bushfire Management Plan

Bushfire Management Plan Page 1 of 2

1/542A Lake Tyers Beach Road, Lake Tyers Beach 3909 Version 1, 1/11/2024 Euca Planning Pty Ltd

Mandatory Condition

The bushfire protection measures forming part of this permit or shown on the endorsed plans, including those relating to construction standards, defendable space, water supply and access, must be maintained to the satisfaction of the responsible authority on a continuing basis. This condition continues to have force and effect after the development authorised by this permit has been

Construction Standard

Building design and all construction works need to comply with a minimum BAL of BAL12.5 from AS 3959.

- Firefighting water supply
 The following requirements apply:

 An effective capacity of 2.500 litres
- Be stored in an above ground water tank constructed of concrete or metal.
- Have all fixed above-ground water pipes and fittings required for firefighting purposes made of corrosive resistant metal.
- Include a separate outlet for occupant use.

No access is required

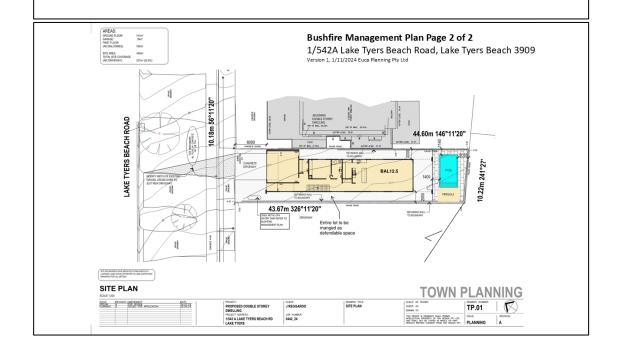
Defendable space extending around the dwelling for the entire lot will be managed in accordance with the following requirements:

Grass must be short cropped and maintained during the declared fire

- danger period.
- All leaves and vegetation debris must be removed at regular intervals during the declared fire danger period.
- Within 10 metres of a building, flammable objects must not be located close to the vulnerable parts of the building.

 Plants greater than 10 cm in height must not be placed within 3m of a
- window or glass feature of the building. Shrubs must not be located under the canopy of trees
- Individual and clumps of shrubs must not exceed 5sq. metres in area and
- must be separated by at least 5 metres.

 Trees must not overhang or touch any elements of the building.
- The canopy of trees must be separated by at least 5 metres.
- There must be a clearance of at least 2 metres between the lowest tree branches and ground level.



This copied document is made available for the sole purpose of enabling its consideration and review as part of a planning process under the Planning and Environment Act 1987. The document must not be used for any purpose which may breach any copyright.

Appendix Two – Flamesol Calculations

Vegetation Height is 3m



Calculated November 1, 2024, 3:05 pm (MDc v.4.9)

1/542A Lake Tyers Beach Road Lake Tyers Beach

Minimum Distance Calculator - AS3959-2018 (Method 2)					
Inputs	Outputs				
Fire Danger Index	100	Rate of spread	33.01 km/h		
Vegetation classification	Scrub	Flame length	30.13 m		
Understorey fuel load	25 t/ha	Flame angle	50 °, 58 °, 64 °, 68 °, 70 ° & 79 °		
Total fuel load	25 t/ha	Elevation of receiver	11.54 m, 12.77 m, 13.54 m, 13.96 m, 14.15 m & 14.79 m		
Vegetation height	m	Fire intensity	426,481 kW/m		
Effective slope	30 °	Transmissivity	0.848, 0.821, 0.791, 0.766, 0.755 & 0.7		
Site slope	0 °	Viewfactor	0.6177, 0.4623, 0.315, 0.2142, 0.1737 & 0.0469		
Flame width	100 m	Minimum distance to < 40 kW/m²	24.1 m		
Windspeed	45 km/h	Minimum distance to < 29 kW/m²	31.3 m		
Heat of combustion	18,600 kJ/kg	Minimum distance to < 19 kW/m²	42.8 m		
Flame temperature	1,090 K	Minimum distance to < 12.5 kW/m²	56.5 m		
		Minimum distance to < 10 kW/m²	64.9000000000001 m		

Rate of Spread - Catchpole et al. 1998

Flame length - Byram, 1959

Elevation of receiver - Douglas & Tan, 2005

Flame angle - Douglas & Tan, 2005

Radiant heat flux - Drysdale, 1999, Sullivan et al., 2003, Douglas & Tan, 2005

This copied document is made available for the sole purpose of enabling its consideration and review as part of a planning process under the Planning and Environment Act 1987. The document must not be used for any purpose which may breach any copyright.

Bushfire Management Plan Page 1 of 2

1/542A Lake Tyers Beach Road, Lake Tyers Beach 3909

Version 1, 1/11/2024 Euca Planning Pty Ltd

BUSHFIRE PROTECTION MEASURES

Mandatory Condition

The bushfire protection measures forming part of this permit or shown on the endorsed plans, including those relating to construction standards, defendable space, water supply and access, must be maintained to the satisfaction of the responsible authority on a continuing basis. This condition continues to have force and effect after the development authorised by this permit has been completed

Construction Standard

Building design and all construction works need to comply with a minimum BAL of BAL12.5 from AS 3959.

Firefighting water supply

The following requirements apply:

- An effective capacity of 2,500 litres
- Be stored in an above ground water tank constructed of concrete or metal.
- Have all fixed above-ground water pipes and fittings required for firefighting purposes made of corrosive resistant metal.
- Include a separate outlet for occupant use.

Access

No access is required

Defendable space

Defendable space extending around the dwelling for the entire lot will be managed in accordance with the following requirements:

- Grass must be short cropped and maintained during the declared fire danger period.
- All leaves and vegetation debris must be removed at regular intervals during the declared fire danger period.
- Within 10 metres of a building, flammable objects must not be located close to the vulnerable parts of the building.
- Plants greater than 10 cm in height must not be placed within 3m of a window or glass feature of the building.
- Shrubs must not be located under the canopy of trees.
- Individual and clumps of shrubs must not exceed 5sq. metres in area and must be separated by at least 5 metres.
- Trees must not overhang or touch any elements of the building.
- The canopy of trees must be separated by at least 5 metres.
- There must be a clearance of at least 2 metres between the lowest tree branches and ground level.

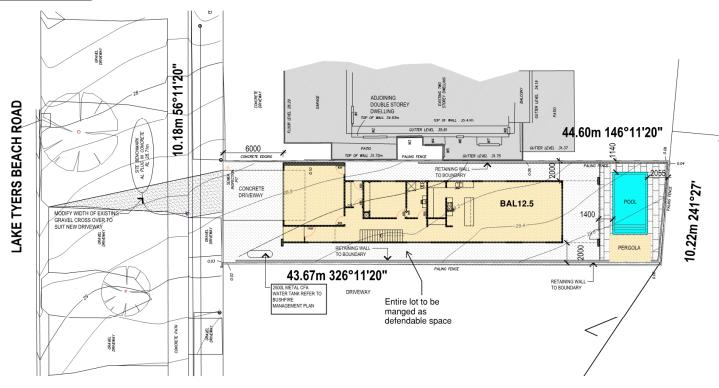
This copied document is made available for the sole purpose of enabling its consideration and review as part of a planning process under the Planning and Environment Act 1987. The document must not be used for any purpose which may breach any copyright.

AREAS: GROUND FLOOR: 141m² 39m² GARAGE: 193m² (INC BALCONIES) SITE AREA: 449mi TOTAL SITE COVERAGE (INC DRIVEWAY): 237m² (52.8%)

Bushfire Management Plan Page 2 of 2

1/542A Lake Tyers Beach Road, Lake Tyers Beach 3909

Version 1, 1/11/2024 Euca Planning Pty Ltd



SITE PLAN

SITE PLAN SCALE 1,200				TOWN F	PLANNING
SSUE PRUSION: JAMPIDMENT: DATE PERMING A SSUED FOR APPLICATION 25.09.24 LANNING A SSUED FOR APPLICATION 25.09.24	PROJECT: PROPOSED DOUBLE STOREY DWELLING PROJECT ADDRESS: 1/542 A LAKE TYERS BEACH RD LAKE TYERS	CLIENT: J REGGARDO JOB NUMBER: 0442_24	DRAWING TITLE: SITE PLAN	SCALE: AS SHOWN SHEET: AS DRAWN: TH THIS DESIGN & DRAWNOS SHALL REMAN INFLLECTURE, ROOPERTY OF TON DESIGN PTY LID AND SHALL NOT BE COPIED IN WHOLE OF PART WITHOUT WRITTEN CONSIDER TROUT UPON DESIGN PTY.	TP.01 ISSUE: PLANNING REVISION: A

AREAS:

SITE AREA:

GROUND FLOOR: GARAGE: FIRST FLOOR

141m² 39m²

(INC BALCONIES):

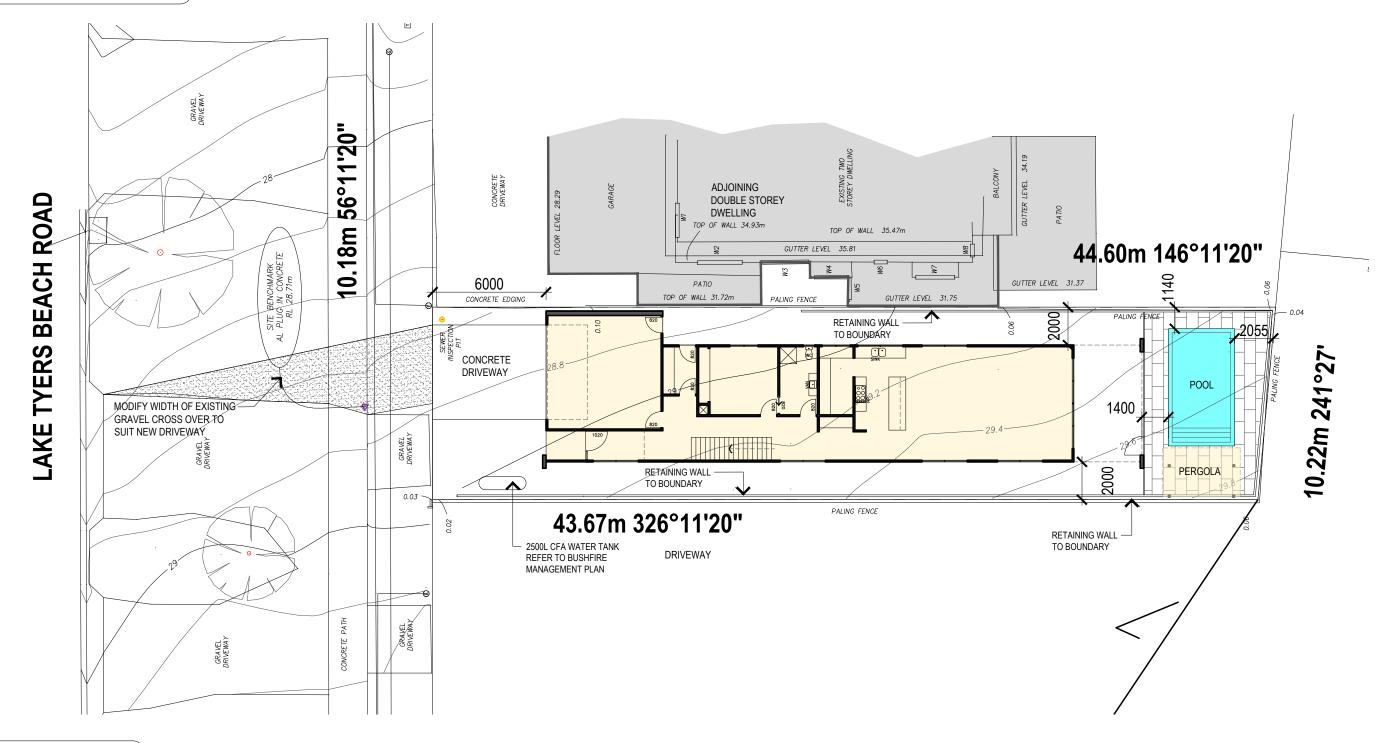
193m² 449m²

TOTAL SITE COVERAGE (INC DRIVEWAY):

237m² (52.8%)

ADVERTISED

This copied document is made available for the sole purpose of enabling its consideration and review as part of a planning process under the Planning and Environment Act 1987. The document must not be used for any purpose which may breach any copyright.



SITE BOUNDARIES HAVE BEEN RE-ESTABLISHED BY A LICENSED LAND SURVEYOR REFER TO LAND SURVEYORS DRAWINGS FOR ALL DETAILS

SITE PLAN

SCALE 1:200

	REVISION:		DATE:
PRELIM	A	FOR REVIEW	24.07.24
PLANNING	Α	ISSUED FOR APPLICATION	26.09.24

PROPOSED DOUBLE STOREY **DWELLING** PROJECT ADDRESS: 1/542 A LAKE TYERS BEACH RD

LAKE TYERS

J REGGARDO JOB NUMBER: 0442_24

DRAWING TITLE: SITE PLAN

SCALE: AS SHOWN SHEET: A3 DRAWN: TH THIS DESIGN & DRAWINGS SHALL REMAIN INTELLECTUAL PROPERTY OF TOH DESIGN BY TO AND SHALL NOT BE COPIED IN WHOLE OF THE CONSENT FROM TOH DESIGN BY TO THE CONSENT FROM TOH DESIGN BY TO THE CONSENT FROM TOH DESIGN BY THE CONSENT FROM TOH BY T

TP.01

Page 64 of 68

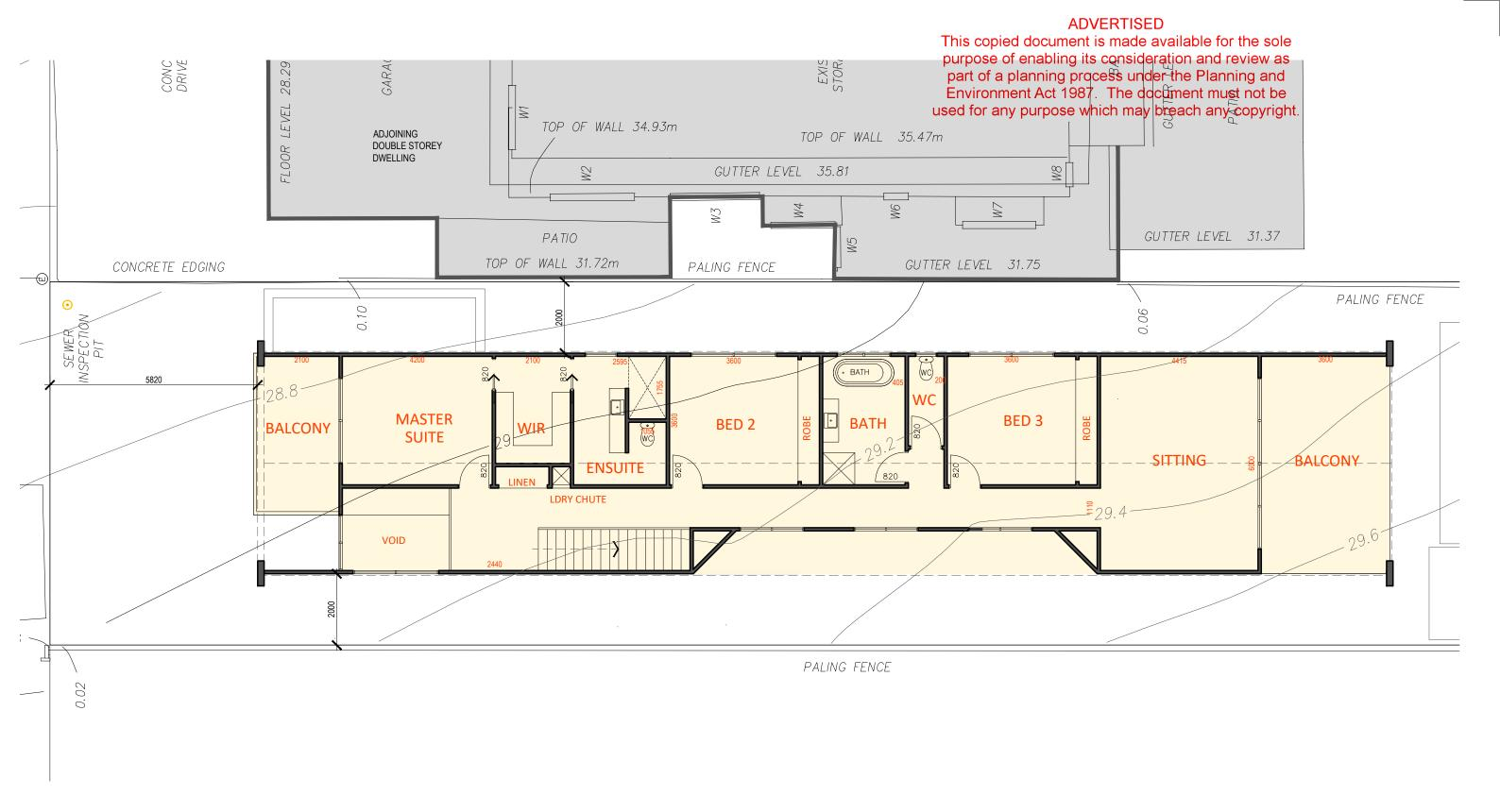
This copied document is made available for the sole purpose of enabling its consideration and review as part of a planning process under the Planning and Environment Act 1987. The document must not be used for any purpose which may breach any copyright. EXISTING TWO STOREY DWELLING CONCRETE DRIVEWAY GUTTER LEVEL GARAGE ADJOINING DOUBLE STOREY 28.29 DWELLING FLOOR LEVEL TOP OF WALL 34.93m TOP OF WALL 35.47m GUTTER LEVEL 35.81 9// GUTTER LEVEL 31.37 PATIO TOP OF WALL 31.72m PALING FENCE BOUNDARY GUTTER LEVEL 31.75 CONCRETE EDGING & PALING FENCE 820 0.00 SEWER INSPECTION PIT SINK WIP **KITCHEN GARAGE** BATHZ. BED 4 **MEALS LIVING** LFRESCO DRIVEWAY ORCH ENTRY 0.03 2500L CFA WATER TANK REFER TO BUSHFIRE MANAGEMENT PLAN PALING FENCE

GROUND FLOOR PLAN

TOWN PLANNING

ADVERTISED

SCALE 1:100				1 - 1 - 1 - 1	
ISSUED FOR APPLICATION 26.09.24	PROJECT: PROPOSED DOUBLE STOREY DWELLING PROJECT ADDRESS: 1/542 A LAKE TYERS BEACH RD	CLIENT: J REGGARDO JOB NUMBER: 0442_24	DRAWING TITLE: GROUND FLOOR PLAN	SCALE: AS SHOWN SHEET: A3 DRAWN: TH THIS DESIGN & DRAWINGS SHALL REMAIN INTELLECTUAL PROPERTY OF TOH DESIGN AT	TP.02 ISSUE: REVISION:
	LAKE TYERS	1,1,22,		AND SHALL NOT BE COPIED IN WHOLE OF WITHOUT WRITTEN CONSENT FROM TDH DESIGN	Page 65 of 68



FIRST FLOOR PLAN

TOWN PLANNING

ISSUE: IREVISION: IAMENDMENT:	IDATE: I	I PROJECT:	CLIENT:	DRAWING TITLE:	SCALE: AS SHOWN	DRAWING NUMBER:	
PRELIM A FOR REVIEW PLANNING A ISSUED FOR APPLICATION	24.07.24 26.09.24	PROPOSED DOUBLE STOREY DWELLING	J REGGARDO	FIRST FLOOR PLAN	SHEET: A3 DRAWN: TH	TP.03	
		PROJECT ADDRESS: 1/542 A LAKE TYERS BEACH RD LAKE TYERS	JOB NUMBER: 0442_24		THIS DESIGN & DRAWINGS SHALL REMAIN INTELLECTUAL PROPERTY OF TOH DESIGN BY LTD AND SHALL NOT BE COPIED IN WHOLE OF FAIT WITHOUT WRITTEN CONSENT FROM TOH DESIGN PT	155UE: 1 ted_2/1/1/1/2/202 2age 66 of 68	REVISION:



This copied document is made available for EXTERNAL MATERIALS AND FINISHES purpose of enabling its consideration and review and 1-rendered LIGHTWEIGHT CLADDING part of a planning process under the Planning and a rendered BRICK Environment Act 1987. The document must not be ccapbing 3-FC CLADDING JAMES HARDIE OBLIQUE used for any purpose which may breach any cladbing 4- APPLIED STONE CLADDING C5 CLADDING 5 - METAL WALL CLADDING - SNAP LOCK

C6 CLADDING 6 - TIMBER STATS

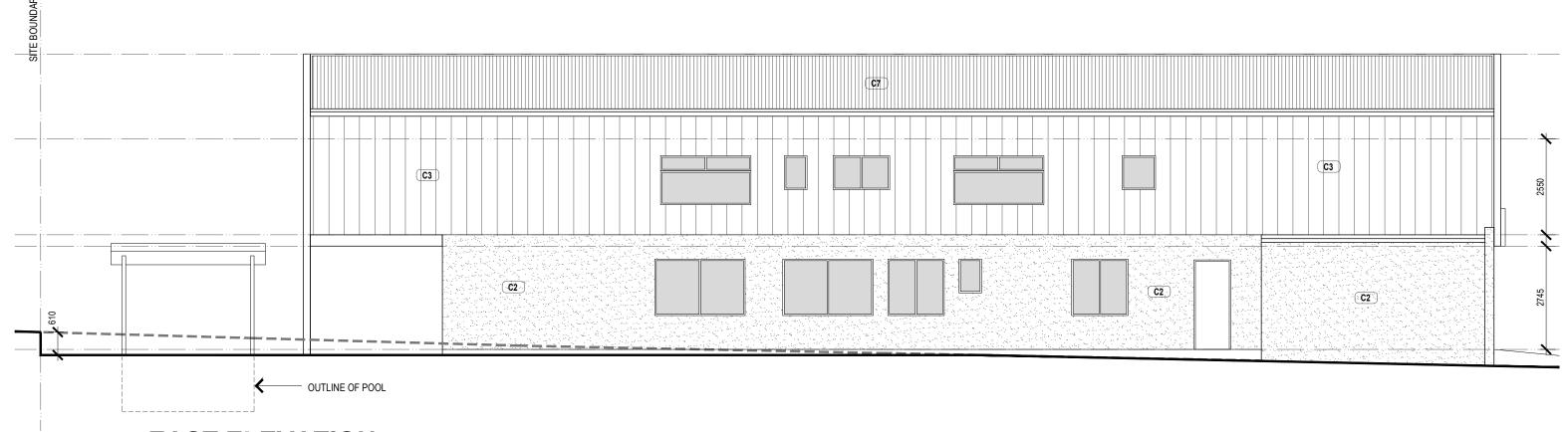
C7 CLADDING 7 - COLORBOND METAL ROOFING

C3 C5 C1 SURFMIST

VERTICAL TIMBER SLATS







EAST ELEVATION

SCALE 1:100

PROPOSED DOUBLE STOREY **DWELLING** PROJECT ADDRESS: 1/542 A LAKE TYERS BEACH RD

LAKE TYERS

J REGGARDO JOB NUMBER: 0442_24

DRAWING TITLE: **ELEVATIONS** SCALE: AS SHOWN SHEET: A3 DRAWN: TH

TP.04

TOWN PLANNING

THIS DESIGN & DRAWINGS SHALL REMAIN INTELLECTUAL PROPERTY OF TOH DESIGN BY LTD AND SHALL NOT BE COPIED IN WHOLE OF THE GLANNING 2024 WITHOUT WRITTEN CONSENT FROM TOH DESIGN BY LTD CONSENT FROM TOH BY LTD REVISION:

Page 67 of 68

FREE STANDING PERGOLA OUTLINE OF POOL NORTH ELEVATION SCALE 1:100

ADVERTISED

This copied document is made available for purpose of enabling its consideration and review Additions 1- RENDERED LIGHTWEIGHT CLADDING part of a planning process under the Plann and Planning process under the Planning and Robert Stoke Environment Act 1987. The document must be cladding 3- FC CLADDING 3- FC CLADDING 3- FC CLADDING - JAMES HARDIE OBLIQUE used for any purpose which may breach any control of the purpose of enabling and purpose which may breach any cladding 5- METAL WALL CLADDING - SNAP LOCK

C6 CLADDING 6 - TIMBER STATS

C7 CLADDING 7 - COLORBOND METAL ROOFING

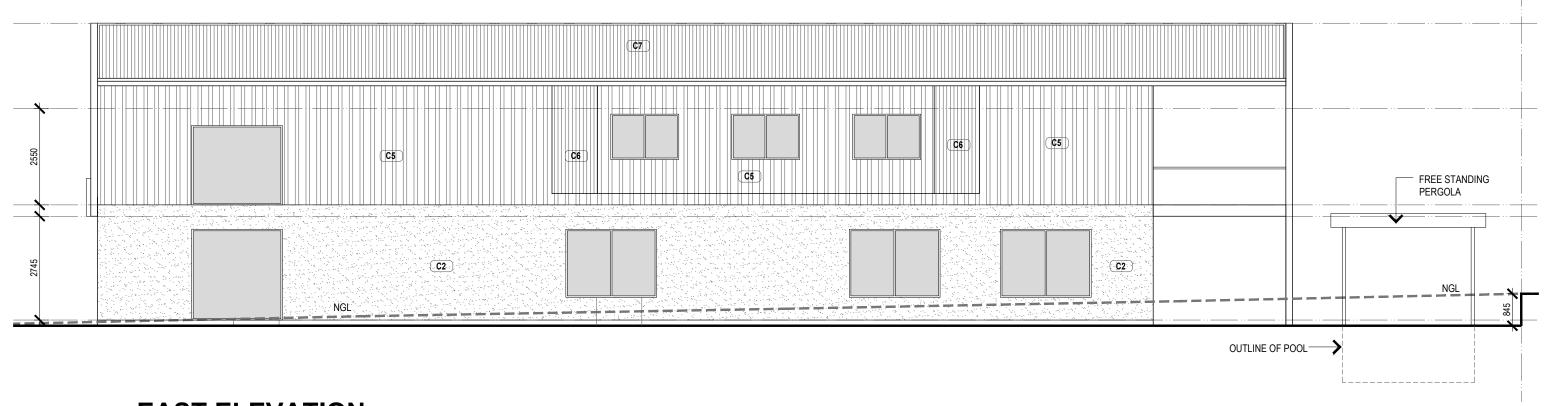




C2 COTTON GREY



STONE CLADDING



EAST ELEVATION

SCALE 1:100

REVISION:		DATE:
A	FOR REVIEW	24.07.24
A	ISSUED FOR APPLICATION	26.09.24
	Α	REVISION: AMENDMENT: A FOR REVIEW A ISSUED FOR APPLICATION

PROJECT:
PROPOSED DOUBLE STOREY
DWELLING
PROJECT ADDRESS:
1/542 A LAKE TYERS BEACH RD

LAKE TYERS

JOB NUMBER: 0442_24

DRAWING TITLE:
ELEVATIONS

SCALE: AS SHOWN
SHEET: A3

DRAWN: TH

THIS DESIGN & DRAWINGS SHALL REMAIN
INTELLECTUAL PROPERTY OF TDH DESIGN BY LTD

TP.05

ISSUE: REVISION:

THIS DESIGN & DRAWINGS SHALL REMAIN INTELLECTUAL PROPERTY OF TOH DESIGN BY TO AND SHALL NOT BE COPIED IN WHOLE OF THE PROPERTY OF THE PROPERTY

Page 68 of 68